

Planning Commission Staff Report

TENTATIVE SUBDIVISION MAP CASE NUMBER: WTM18-001 (Lemmon Valley Heights)

BRIEF SUMMARY OF REQUEST: 206-lot single-family residential, common open space subdivision.

STAFF PLANNER: Planner's Name: Roger Pelham, MPA, Senior Planner

> Phone Number: 775.328.3622

E-mail: rpelham@washoecounty.us

CASE DESCRIPTION

For possible action, hearing, and discussion to approve a 206-lot single-family residential, common open space subdivision. Lot sizes are proposed to range from a minimum size of 4,500 square feet (± .10 acres) to a maximum size of 17,206 square feet (± .39 acres) with an average size of 6,540 square feet (± .15 acres). Side yard setbacks are proposed to be reduced from a minimum of 8 feet to a minimum of 5 feet, and lot widths from 80 feet to 45 feet minimum.

Applicant: JDS LLC

JDS LLC and Jennifer Jory and Sunrinder Property Owner:

Preet

1200 Estates Road Location:

080-635-01, 080-635-02, 080-730-35, 080-APNs:

730-21, and 552-210-07

Parcel Size: ± 128.5 acres total

Master Plan

Rural (R) and Suburban Residential (SR) Categories:

General Rural (GR, ±59.95 acres, 1 dwelling Regulatory per 40 acres) and Medium Density Suburban Zones:

(MDS, ±68.64 acres, 3 dwellings per acre)

Area Plan: North Valleys Citizen Advisory North Valleys

Board:

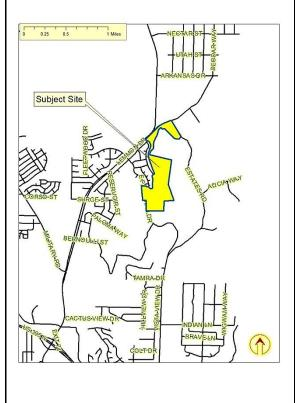
Authorized in Article 608, Tentative Development

Subdivision Maps and Article 408, Common Code: Open Space Development

Commission 5 – Commissioner Herman District:

34 and 35, T21N, R19E

Section/Township/Range: MDM, Washoe County, NV



STAFF RECOMMENDATION

APPROVE

APPROVE WITH CONDITIONS

DENY

POSSIBLE MOTION

I move that after giving reasoned consideration to the information contained in the staff report and information received during the public hearing, the Washoe County Planning Commission approve Tentative Subdivision Map Case Number WTM18-001 for JDS LLC, having made all ten findings in accordance with Washoe County Development Code Section 110.608.25

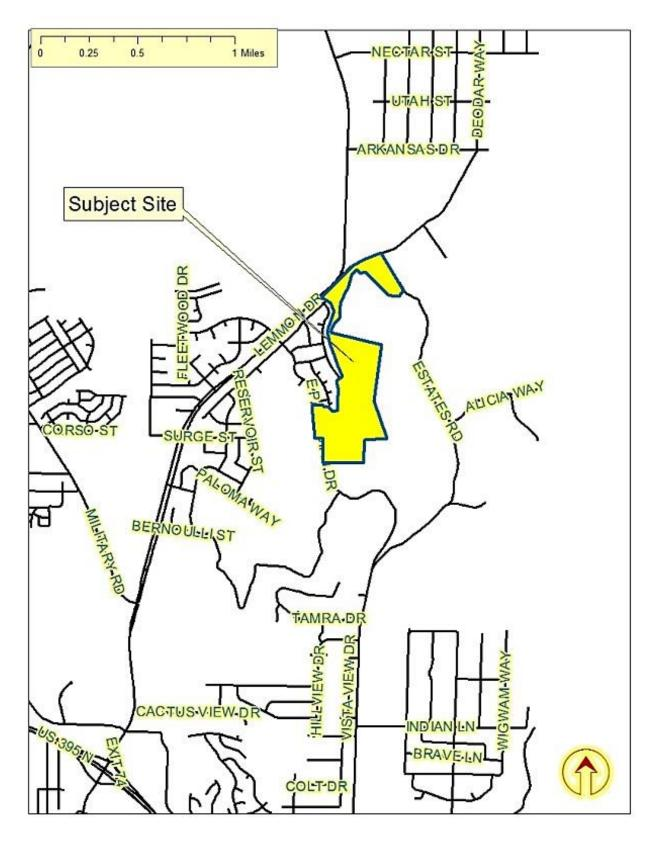
(Motion with Findings on Pages 13 and 14)

Staff Report Contents

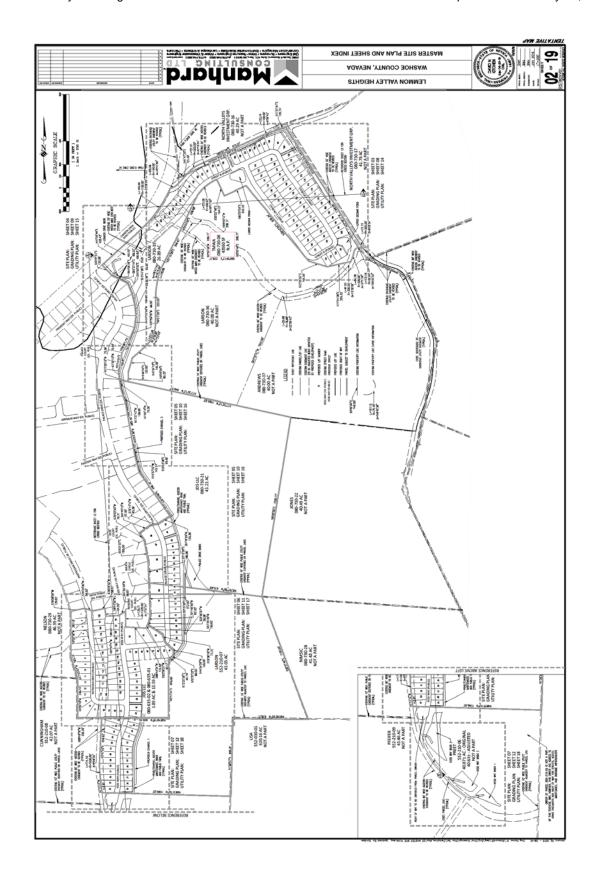
| Vicinity Map | 3 |
|---|-----------|
| Site Plan Tentative Subdivision Map Explanation Project Evaluation North Valleys Citizen Advisory Board (NVCAB) Reviewing Agencies Staff Comment on Required Findings Recommendation Motion | |
| | 7 |
| | 7 |
| | 10 |
| | 10 |
| | 11 |
| | 13 |
| | 13 |
| Appeal Process | |
| Exhibits Contents | |
| Conditions of Approval | Exhibit A |
| Citizen Advisory Board Minutes | Exhibit E |
| Agency Comments and Conditions | Exhibit C |
| Public Notice | Exhibit D |
| Public Comment | Exhibit E |
| Approved, Unbuilt Subdivision Map | Exhibit F |

The complete application for this project can be viewed at: http://bit.ly/2npyEGc

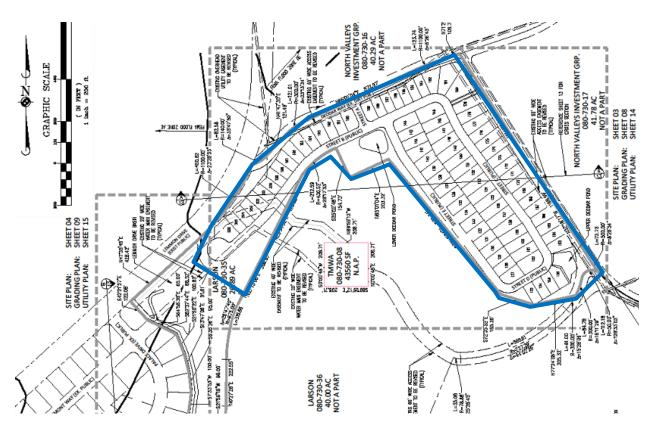
The complete plan set for this project can be viewed at: http://bit.ly/2GwhDBX



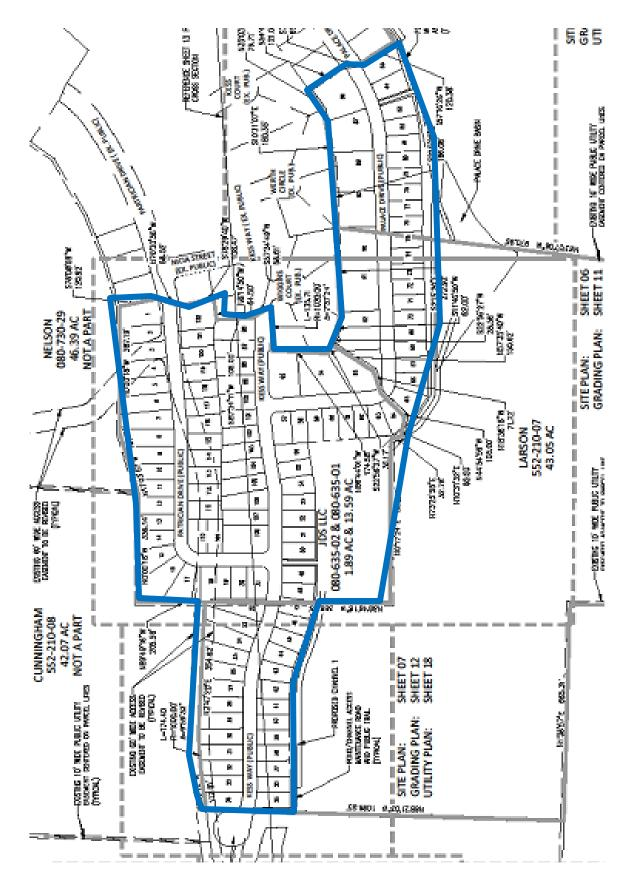
Vicinity Map



Site Plan



Detail Site Plan (Northern Development Area)



Detail Site Plan (Southern Development Area)

Tentative Subdivision Map Explanation

The purpose of a Tentative Subdivision Map is:

- To allow the creation of saleable lots;
- To implement the Washoe County Master Plan, including the Area Plans, and any specific plans adopted by the County;
- To establish reasonable standards of design and reasonable procedures for subdivision and re-subdivision in order to further the orderly layout and use of land and insure proper legal descriptions and monumenting of subdivided land; and;
- To safeguard the public health, safety and general welfare by establishing minimum standards of design and development for any subdivision platted in the unincorporated area of Washoe County.

If the Planning Commission grants an approval of the Tentative Subdivision Map, that approval is subject to Conditions of Approval. Conditions of Approval are requirements that need to be completed during different stages of the proposed project. Those stages are typically:

- Prior to recordation of a final map.
- Prior to obtaining a final inspection and/or a certificate of occupancy on a structure.
- Prior to the issuance of a business license or other permits/licenses.
- Some Conditions of Approval are referred to as "Operational Conditions." These conditions must be continually complied with for the life of the project.

The Conditions of Approval for Tentative Subdivision Map Case Number WTM18-001 are attached to this staff report and will be included with the Action Order, if the Tentative Subdivision Map is approved by the Washoe County Planning Commission.

The subject property includes regulatory zones of Medium Density Suburban (MDS) and General Rural (GR). The total number of residences allowed, based upon the existing zoning is 206. The applicant is requesting to create 206 residential lots. This is permissible based upon the approval of a Tentative Subdivision Map by Washoe County and compliance with all generally applicable provisions of the Development Code.

Article 406, Common Open Space Development, allows general development standards to be varied with the approval of a tentative subdivision map. In this case, side yard setbacks are proposed to be reduced from a minimum of 8 feet to a minimum of 5 feet, and lot widths from 80 feet to 45 feet minimum.

Project Evaluation

The applicant has requested approval of a Tentative Subdivision Map to create a 206-lot single-family residential, common open space subdivision. Lot sizes are proposed to range from a minimum size of 4,500 square feet (± .10 acres) to a maximum size of 17,206 square feet (± .39 acres) with an average size of 6,540 square feet (± .15 acres). The project area includes approximately 68.64 acres of area that has a regulatory zone of Medium Density Suburban (MDS) which allows three dwellings to the acre. The MDS area allows a total of 205 dwelling units. The project area also includes approximately 59.95 acres of General Rural (GR) and allows one dwelling for each 40 acres. The GR area allows one additional dwelling unit. Dwellings are proposed to be developed in an area of approximately 31 acres. The remaining

area of approximately 88 acres will be used as common open space and will include infrastructure that supports the proposed development, particularly drainage improvements. The common areas and drainage improvements are proposed to be maintained by a Home Owners Association (HOA) that will be established by the developer.

In 2017 a Master Plan Amendment and Regulatory Zone amendment were approved on the subject site which moved the MDS regulatory zone from the steeper slopes to the flatter areas to facilitate development with minimal disturbance of steep slopes.

The proposed configuration of the subdivision seeks to create minimal disturbance of steep slopes. Because more than 20 percent of the site includes slopes that are 15 percent or greater this proposed subdivision is subject to Hillside Development standards as required by Article 424 of the Washoe County Development Code.

Among the requirements of Article 424 is the requirement for a site analysis, map of the developable area of the project site and a slope map. Those maps and analysis are included with the application materials (see Exhibit C to this report). The analysis indicates that development is proposed to take place on the suitable areas and is proposed to leave most of the steep hillsides in a native condition.

Article 424 also requires that any portion of a hillside development which has been deemed unsuitable for development must be designated as permanent open space and the uses shall be limited to paths, trails, outdoor recreation, utilities and drainage improvements. The land is also required to be offered for dedication. However, it is unlikely that the County will accept the dedication at this time. The proposed subdivision application materials comply with these requirements.

Article 424 also requires standards for the locations of dwellings, including clustering, placing dwellings on the natural slope and preserving the hillside. Likewise, there are standards for parking, building envelopes, fences, preservation of natural features, open space and trail easements, grading must mimic the natural contour of the land and all areas are required to be revegetated. The proposed subdivision application materials, along with the proposed conditions of approval (see Exhibit A to this report) will ensure that the development complies with these requirements. The design of the proposed subdivision also complies with the generally applicable standards for fire protection and for street design.

The proposed configuration of the subdivision also seeks to create common open space. For this reason the project is subject to Common Open Space Development standards as required by Article 406 of the Washoe County Development Code. As previously stated, among the provisions of Article 406 is the requirement for a site analysis and map of the developable area of the project site. The proposed subdivision application materials comply with these requirements and the proposed configuration of the subdivision seeks to create minimal disturbance of steep slopes. Conditions of approval are required by Article 406 to provide for ongoing maintenance of the common open space area by the HOA. These conditions have been included in the recommended conditions of approval (see Exhibit A to this report).

Article 438, Grading, includes many standards regarding the proposed changes to the landform that are applicable to this project. The proposed subdivision application materials indicate many proposed cut-and-fill slopes that are greater than ten feet in height. Retaining walls will be required in all such cases. The inclusion of retaining walls will reduce the disturbance of the hillsides and will reduce the amount of grading overall. Retaining walls must be setback from existing property lines in accordance with Article 438. The application materials also indicate

that all proposed slopes are 3 horizontal to 1 vertical (3H:1V) which is compliant with the provisions of Article 438.

Article 420, Storm Drainage Standards, provides standards for managing storm water on projects like the proposed tentative subdivision map. The County Engineer is primarily responsible for ensuring compliance with these standards. The Lemmon Valley area has experienced substantial flooding within the last year. The proposed subdivision application materials indicate that the improvements proposed will not only account for the additional storm water runoff created by the new development, but will also detain some of the existing storm water flow at the subject site. Code requires that new development retain any increase in storm water runoff; however, the plans submitted by the applicant exceed that standard. Thus, it is anticipated that storm water runoff which contributes to flooding in the area may be reduced after the project is completed, as the applicants are proposing to exceed the minimum code requirements for storm water detention. The plans for this subdivision have been reviewed by the County Engineer who has recommended approval, subject to a stringent set of conditions to ensure that storm water runoff is appropriately mitigated.

Article 422, Water and Sewer Resource Requirements, provides standards for provision of water and sewer to new subdivisions. The County Engineer is primarily responsible for ensuring compliance with sewer requirements. The County Engineer has reviewed the plans for tis development and has recommended approval with conditions. Those conditions of approval have been included in the recommendation attached to this report. The proposed subdivision application materials indicate that the necessary services are available and will be extended to serve the new dwellings. Water will be provided by the Truckee Meadows Water Authority (TMWA) to the new dwellings. Again, service will be extended to the new dwellings and all applicable provisions requiring dedication of water rights will be required to be complied with, prior to approval of new dwellings.

The proposed configuration of the lots and grading of the land within the subdivision is also subject to the requirements of the North Valleys Area Plan. Among the applicable provisions are requirements for the grading to: Minimize disruption to natural topography; utilize natural contours and slopes; complement the natural characteristics of the landscape; and preserve existing vegetation and ground coverage to minimize erosion and minimize cuts and fills. The proposed subdivision application materials show general compliance with these requirements.

The North Valleys Area Plan includes several design features that are required to be included in subdivisions in the "Lemmon Valley Suburban Character Management Area." These policies require that the applicant shall: provide for perimeter parcel sizes that match the existing residential parcels; limit all dwellings to a single story located on the perimeter when adjacent to or across a street from existing residential development; vary setbacks and driveway design; construct no more than 25% of the total residential units in the same architectural elevation; limit the use of block, concrete, or similar material to posts, pillars and similar uses for fence construction; minimize the use of street lighting; establish landscape designs that emphasize the use of native vegetation, with non-native and atypical vegetation integrated sparingly into any landscaped area. Homebuilders must offer at least two separate xeriscape options. These provisions have been addressed in the application materials and have been included in the recommended conditions of approval (see Exhibit A to this report). One tree in the front yard of each dwelling and additional street trees are also required. Appropriate recommended conditions of approval have been included.

Traffic on Lemmon Drive has been identified as a concern during the review of this project. The application materials include a traffic study that indicates that, "Traffic generated by the

proposed Lemmon Valley Subdivision will have some impact on the adjacent street network. The following recommendations are made to mitigate the project traffic impacts. It is recommended that any required signing, striping or traffic control improvements comply with Washoe County Requirements. It is recommended that the segment of Deodar Way adjacent to the site and all internal subdivision streets be constructed per Washoe County standards." The report indicates that all existing intersections are shown to perform within policy level of service with the proposed project.

The North Valleys is well known for occasional strong winds. One concern is the durability of fencing between the new subdivision and existing dwellings. Fencing between existing and new dwellings helps to mitigate the impact of the new dwellings on the existing residents. Staff has worked with the applicant to craft a condition of approval to require durable materials for fences in those locations.

Impact upon existing school capacity is an issue that is often discussed during the review of new residential subdivisions. The Washoe County School District provided comments indicating that the additional students that are anticipated to live in the new subdivision would not increase capacity in any of the zoned schools to above the rated capacity of those schools. With the addition of students from the proposed subdivision, Lemmon Valley Elementary School would be at 96% capacity, O'Brien Middle School would be at 80% capacity and North Valleys High School would be at 99% capacity.

Fire services will be provided by the Truckee Meadows Fire Protection District (TMFPD). The nearest fire station is located on Silver Lake Boulevard approximately 3 miles from the development site. Fire hydrants will be required to meet minimum location and fire flow requirements. TMFPD will review proposed landscaping and fencing materials pursuant to Fire Codes. Any developments on the property shall meet the requirements of Washoe County Code Chapter 60.

Based upon the close compliance with the application materials, it is clear that the applicant has worked diligently to submit a subdivision request that conforms to all generally and specifically applicable provisions of the Development Code, Master Plan and Area Plan. For this reason staff recommends approval of the subdivision, with the conditions of approval included as Exhibit A.

North Valleys Citizen Advisory Board (NVCAB)

The proposed project was presented by the applicant's representative, Chris Baker, at the regularly scheduled North Valleys Citizen Advisory Board meeting on February 12, 2018. The attached CAB minutes reflect discussion generally in opposition to approval of the project based upon impacts to roads, schools and traffic flow. The applicant emphasized that storm water runoff will be reduced after development. The CAB took action to recommend approval of the project with a vote of 4 in favor and 1 opposed. Roger Edwards moved for approval. Teresa Aquila seconded. Jean Harris opposed.

Reviewing Agencies

• <u>Washoe County Planning and Building Division</u> addressed the construction hours, and compliance with grading and Development Code provisions.

Contact: Roger Pelham, 328-3622, rpelham@washoecounty.us

 Washoe County Engineering and Capital Projects Division addressed traffic calming, street connections, standards for sewer and water connections, as well as general standards and conditions for tentative subdivision maps.

Contacts: Clara Lawson, PE, PTOE, Licensed Engineer, 775.328.3603, and Leo R. Vesely, PE, CFM, 775.328.2313, and Timothy Simpson, P.E., 775.954.4648.

Washoe County Sheriff's Office noted that, "the Sheriff's Office Patrol Division has no particular concerns with the Lemmon Valley Heights project, it is fair to anticipate the project will bring additional traffic related issues and calls for service from the new residents. As there is no trigger point or requirement to add law enforcement as a population increases, the Sheriff's Office will be further stretched to provide for the safety and needs of the community with its existing personnel.

Contact: Captain Tim O'Connor, 328-3354, toconnor@washoecounty.us

 <u>Nevada Department of Environmental Protection</u> provided two letters, one recommending approval based upon connection to community water and sewer services, the other recommending denial until a "will-serve" letter from the sewer provider is provided. The project will be served by Washoe County sewer services.

Contact: Patrick Mohn, 775.687.9419, pmohn@ndep.nv.gov and Taylor Adams, 775.684.4670, tadams@ndep.nv.gov

 Washoe County School District provided comments indicating that, with the addition of students from the proposed subdivision, Lemmon Valley Elementary School would be at 96% capacity, O'Brien Middle School would be at 80% capacity and North Valleys High School would be at 99% capacity.

Contact: Mike Boster, 775.789.3810, mboster@washoeschools.net

- Washoe County Planning and Building Division (Water Rights) noted that the proposed project will be annexed into the service territory for the Truckee Meadows Water Authority.
 Contact: Vahid Behmaram, 775.328.3600, vbehmaram@washoecounty.us
- Washoe County Health District Emergency Medical Services noted that the proposed project would not create any adverse impact.

Contact: Christina Conti, 775.326.6042, cconti@washoecounty.us

Staff Comment on Required Findings

Washoe County Code Section 110.608.25 of Article 608, *Tentative Subdivision Maps*, requires that all of the following findings be made to the satisfaction of the Washoe County Planning Commission before granting approval of the abandonment request. Staff has completed an analysis of the application and has determined that the proposal is in compliance with the required findings as follows.

- 1) <u>Plan Consistency</u>. That the proposed map is consistent with the Master Plan and any specific plan.
 - Staff Comment: The proposed map is consistent with all goals and plicieis of the Master Plan including the residential density and lot design required by the Master Plan and the North Valley Area Plan. There are no specific plans associated with this property.
- 2) <u>Design or Improvement</u>. That the design or improvement of the proposed subdivision is consistent with the Master Plan and any specific plan.

Tentative Subdivision Map Case Number WTM18-001
Page 11 of 14

LEMMON VALLEY HEIGHTS

Staff Comment: As detailed in this report all applicable design features that are required to be included in subdivisions in the "Lemmon Valley Suburban Character Management Area" have been included in the application submittal.

3) <u>Type of Development</u>. That the site is physically suited for the type of development proposed.

Staff Comment: The number of dwellings and configuration of the proposed subdivision is consistent with the requirements of the master plan; impacts associated with the proposed subdivision will be appropriately mitigated, based upon the imposition of appropriate conditions of approval as included at Exhibit A to this report. For this reason it is the opinion of staff that the site is physically suited for the type of development proposed.

4) <u>Availability of Services</u>. That the subdivision will meet the requirements of Article 702, Adequate Public Facilities Management System.

Staff Comment: The proposed subdivision will meet the requirements of Article 702, Adequate Public Facilities Management System, as sanitary sewer service will be provided to all new dwellings and there is sufficient capacity in the sewage system to accommodate the sewage created.

5) <u>Fish or Wildlife</u>. That neither the design of the subdivision nor any proposed improvements is likely to cause substantial environmental damage, or substantial and avoidable injury to any endangered plant, wildlife or their habitat.

Staff Comment: Neither the design of the proposed subdivision nor any proposed improvements is likely to cause substantial environmental damage, or substantial and avoidable injury to any endangered plant, wildlife or their habitat, because the proposed subdivision is located adjacent to existing development of a similar pattern and sufficient open space is being preserved within and around the development.

6) <u>Public Health</u>. That the design of the subdivision or type of improvement is not likely to cause significant public health problems.

Staff Comment: Community water service and community sewer service will be provided to all proposed dwellings. The proposed subdivision application was provided to the Washoe County Health District, and no recommendations for denial were received. Therefore staff has determined that the design of the subdivision or type of improvement is not likely to cause significant public health problems.

7) <u>Easements</u>. That the design of the subdivision or the type of improvements will not conflict with easements acquired by the public at large for access through, or use of property within, the proposed subdivision.

Staff Comment: Walking trails and emergency access have been included in the proposed subdivision application materials. Therefore staff has determined that the design of the subdivision or the type of improvements will not conflict with easements acquired by the public at large for access through, or use of property within, the proposed subdivision.

LEMMON VALLEY HEIGHTS

- 8) <u>Access</u>. That the design of the subdivision provides any necessary access to surrounding, adjacent lands and provides appropriate secondary access for emergency vehicles.
 - Staff Comment: Walking trails, emergency access and public roadways have been included in the proposed subdivision application materials. Therefore staff has determined that the design of the subdivision provides any necessary access to surrounding, adjacent lands and provides appropriate secondary access for emergency vehicles.
- 9) <u>Dedications</u>. That any land or improvements to be dedicated to the County is consistent with the Master Plan.
 - Staff Comment: The open space associated with this proposed subdivision will remain in the ownership of the proposed Home Owners Association (HOA). Infrastructure improvements built to County standards may be accepted by the appropriate agencies. For this reason staff has determined that any land or improvements to be dedicated to the County is consistent with the Master Plan.
- 10) <u>Energy</u>. That the design of the subdivision provides, to the extent feasible, for future passive or natural heating or cooling opportunities in the subdivision.
 - Staff Comment: To the extent feasible, the design of the subdivision provides for future passive or natural heating or cooling opportunities.

Recommendation

Those agencies which reviewed the application recommended conditions in support of approval of the project. Therefore, after a thorough analysis and review, Tentative Subdivision Map Case Number WTM18-001 is being recommended for approval with conditions. Staff offers the following motion for the Board's consideration.

Motion

I move that, after giving reasoned consideration to the information contained in the staff report and information received during the public hearing, the Washoe County Planning Commission approve Tentative Subdivision Map Case Number WTM18-001 for JDS LLC, having made all ten findings in accordance with Washoe County Code Section 110.608.25:

- 1) <u>Plan Consistency</u>. That the proposed map is consistent with the Master Plan and any specific plan;
- 2) <u>Design or Improvement</u>. That the design or improvement of the proposed subdivision is consistent with the Master Plan and any specific plan;
- 3) <u>Type of Development</u>. That the site is physically suited for the type of development proposed;
- 4) <u>Availability of Services</u>. That the subdivision will meet the requirements of Article 702, Adequate Public Facilities Management System;

- 5) <u>Fish or Wildlife</u>. That neither the design of the subdivision nor any proposed improvements is likely to cause substantial environmental damage, or substantial and avoidable injury to any endangered plant, wildlife or their habitat;
- 6) <u>Public Health</u>. That the design of the subdivision or type of improvement is not likely to cause significant public health problems;
- 7) <u>Easements</u>. That the design of the subdivision or the type of improvements will not conflict with easements acquired by the public at large for access through, or use of property within, the proposed subdivision;
- 8) Access. That the design of the subdivision provides any necessary access to surrounding, adjacent lands and provides appropriate secondary access for emergency vehicles:
- 9) <u>Dedications</u>. That any land or improvements to be dedicated to the County is consistent with the Master Plan; and
- 10) <u>Energy</u>. That the design of the subdivision provides, to the extent feasible, for future passive or natural heating or cooling opportunities in the subdivision.

Appeal Process

Planning Commission action will be effective 10 calendar days after the written decision is filed with the Secretary to the Planning Commission, unless the action is appealed to the Washoe County Board of County Commissioners, in which case the outcome of the appeal shall be determined by the Washoe County Board of County Commissioners. Any appeal must be filed in writing with the Planning and Building Division within 10 calendar days from the date the written decision is filed with the Secretary to the Planning Commission and mailed to the applicant.

xc: Applicant: JDS LLC, Attn: Derek Larson, 7500 Rough Rock Road, Reno, NV 89502

Property Owner: JDS LLC and Jennifer Jory and Sunrinder Preet, 7500 Rough Rock Road,

Reno, NV 89502

Representatives: Manhard Consulting, Attn: Karen Downs, 9580 Double R Boulevard, Suite

101, Reno, NV 89521



Exhibit A Conditions of Approval

Tentative Subdivision Map Case Number WTM18-001

The project approved under Tentative Subdivision Map Case Number WTM18-001 shall be carried out in accordance with the Conditions of Approval granted by the Planning Commission on March 6, 2018. Conditions of Approval are requirements placed on a permit or development by each reviewing agency. These Conditions of Approval may require submittal of documents, applications, fees, inspections, amendments to plans, and more. These conditions do not relieve the applicant of the obligation to obtain any other approvals and licenses from relevant authorities required under any other act.

<u>Unless otherwise specified</u>, all conditions related to the approval of this Tentative Subdivision Map shall be met or financial assurance must be provided to satisfy the conditions of approval prior to issuance of a grading or building permit. The agency responsible for determining compliance with a specific condition shall determine whether the condition must be fully completed or whether the applicant shall be offered the option of providing financial assurance. All agreements, easements, or other documentation required by these conditions shall have a copy filed with the County Engineer and the Planning and Building Division.

Compliance with the conditions of approval related to this Tentative Subdivision Map is the responsibility of the applicant, his/her successor in interest, and all owners, assignees, and occupants of the property and their successors in interest. Failure to comply with any of the conditions imposed in the approval of the Tentative Subdivision Map may result in the institution of revocation procedures.

Washoe County reserves the right to review and revise the conditions of approval related to this Tentative Subdivision Map should it be determined that a subsequent license or permit issued by Washoe County violates the intent of this approval.

For the purpose of conditions imposed by Washoe County, "may" is permissive and "shall" or "must" is mandatory.

Conditions of Approval are usually complied with at different stages of the proposed project. Those stages are typically:

- Prior to recordation of a final map.
- Prior to obtaining a final inspection and/or a certificate of occupancy.
- Prior to the issuance of a business license or other permits/licenses.
- Some "Conditions of Approval" are referred to as "Operational Conditions." These conditions must be continually complied with for the life of the project.

The Washoe County Commission oversees many of the reviewing agencies/departments with the exception of the following agencies:

• The DISTRICT BOARD OF HEALTH, through the Washoe County Health District, has jurisdiction over all public health matters in the Health District.

Any conditions set by the Health District must be appealed to the District Board of Health.

STANDARD CONSIDERATIONS FOR SUBDIVISIONS Nevada Revised Statutes 278.349

Pursuant to NRS 278.349, when contemplating action on a tentative subdivision map, the governing body, or the planning commission if it is authorized to take final action on a tentative map, shall consider:

- (a) Environmental and health laws and regulations concerning water and air pollution, the disposal of solid waste, facilities to supply water, community or public sewage disposal and, where applicable, individual systems for sewage disposal;
- (b) The availability of water which meets applicable health standards and is sufficient for the reasonably foreseeable needs of the subdivision;
- (c) The availability and accessibility of utilities;
- (d) The availability and accessibility of public services such as schools, police and fire protection, transportation, recreation and parks;
- (e) Conformity with the zoning ordinances and master plan, except that if any existing zoning ordinance is inconsistent with the master plan, the zoning ordinance takes precedence;
- (f) General conformity with the governing body's master plan of streets and highways;
- (g) The effect of the proposed subdivision on existing public streets and the need for new streets and highways to serve the subdivision;
- (h) Physical characteristics of the land such as floodplain, slope and soil;
- (i) The recommendations and comments of those entities reviewing the tentative map pursuant to NRS 278.330 and 278.335; and
- (j) The availability and accessibility of fire protection, including, but not limited to, the availability and accessibility of water and services for the prevention and containment of fires, including fires in wild lands.

THE FOLLOWING ARE CONDITIONS OF APPROVAL REQUIRED BY THE REVIEWING AGENCIES. EACH CONDITION MUST BE MET TO THE SATISFACTION OF THE ISSUING AGENCY.

Washoe County Planning and Building Division

1. The following conditions are requirements of the Planning and Building Division, which shall be responsible for determining compliance with these conditions.

Contact Name – Roger Pelham, (775) 328-3622

- a. The applicant shall demonstrate substantial conformance to the plans approved as part of this special use permit.
- b. The subdivision shall specifically be in substantial conformance with the provisions of Washoe County Development Code Article 604, Design Requirements, Article 608, Tentative Subdivision Maps, Article 424 Hillside Development, Article 406, Common Open Space Development, Article 438, Grading as well as all other generally applicable provisions of Washoe County Code.
- c. Final maps and final construction drawings shall comply with all applicable statutes, ordinances, rules, regulations and policies in effect at the time of submittal of the tentative map or, if requested by the developer and approved by the applicable agency, those in effect at the time of approval of the final map.
- d. In accordance with NRS 278.360, the sub-divider shall present to Washoe County a final map, prepared in accordance with the tentative map, for the entire area for which a tentative map has been approved, or one of a series of final maps, each covering a portion of the approved tentative map, within four years after the date of approval of the tentative map or within one year of the date of approval for subsequent final maps. On subsequent final maps, that date may be extended by two years if the extension request is received prior to the expiration date.
- e. Final maps shall be in substantial compliance with all plans and documents submitted with and made part of this tentative map request, as may be amended by action of the final approving authority.
- f. All final maps shall contain the applicable portions of the following jurat:

The Tentative Map for TM case number for map name was APPROVED BY THE WASHOE COUNTY PLANNING COMMISSION ON DATE.

THIS FINAL MAP, MAP NAME AND UNIT/PHASE #, MEETS ALL APPLICABLE STATUTES, ORDINANCES AND CODE PROVISIONS, IS IN SUBSTANTIAL CONFORMANCE WITH THE TENTATIVE MAP AND ITS CONDITIONS, WHICH ARE INCORPORATED HEREIN BY THIS REFERENCE, AND THOSE CONDITIONS HAVE BEEN SATISFIED FOR RECORDATION OF THIS MAP, EXCEPT THAT THE "OPERATIONAL CONDITIONS" CONTAINED IN THE RECORDED ACTION ORDER SHALL REMAIN IN FULL FORCE AND EFFECT IN PERPETUITY.

IF ALL LOTS ON THIS MAP ARE REVERTED TO ACREAGE AND A NEW SUBDIVISION APPROVAL IS OBTAINED AT A FUTURE DATE, THE PROVISIONS OF THIS APPROVAL SHALL BE NULL AND VOID, UPON APPROVAL BY WASHOE COUNTY OF THOSE ACTIONS.

[Omit the following paragraph if this is the first and last (only) final map.]

THE NEXT FINAL MAP FOR <TM CASE NUMBER> MUST BE APPROVED AND ACCEPTED FOR RECORDATION BY THE PLANNING AND BUILDING DIVISION DIRECTOR ON OR BEFORE THE EXPIRATION DATE, THE ____ DAY OF ____, 20___, OR AN EXTENSION OF TIME FOR THE TENTATIVE MAP MUST BE APPROVED BY THE WASHOE COUNTY PLANNING COMMISSION ON OR BEFORE SAID DATE.

THIS FINAL MAP IS APPROVED AND ACCEPTED FOR RECORDATION THIS _____ DAY OF ____, 20____ BY THE PLANNING AND BUILDING DIVISION DIRECTOR. THE OFFER OF DEDICATION FOR STREETS, SEWERS , ETC. IS REJECTED AT THIS TIME, BUT WILL REMAIN OPEN IN ACCORDANCE WITH NRS CHAPTER 278.

MOJRA HAUENSTAIN, DIRECTOR, PLANNING AND BUILDING

g. A note shall be placed on all grading plans and construction drawings stating:

NOTE

Should any cairn or grave of a Native American be discovered during site development, work shall temporarily be halted at the specific site and the Sheriff's Office as well as the State Historic Preservation Office of the Department of Conservation and Natural Resources shall be immediately notified per NRS 383.170.

h. The final map shall designate faults that have been active during the Holocene epoch of geological time, and the final map shall contain the following note:

NOTE

No habitable structures shall be located on a fault that has been active during the Holocene epoch of geological time.

- i. The developer and all successors shall direct any potential purchaser of the site to meet with the Planning and Building Division to review conditions of approval prior to the final sale of the site. Any subsequent purchasers of the site shall notify the Planning and Building Division of the name, address, telephone number and contact person of the new purchaser within thirty (30) days of the final sale.
- j. Lot standards for this development shall include: Minimum Lot Dimension: 45 feet; Front Yard Setbacks: 20 feet; Side Yard Setback: 5 feet; Rear Yard Setback: 20 feet. Minimum lot width shall be 45 feet.
- k. Failure to comply with all conditions of approval shall render this approval null and void.

- I. Grading shall comply with all applicable provisions of Article 438, of the Washoe County Development Code. Specifically, no slopes shall be greater than 10 feet in elevation. Retaining walls are required. All retaining walls shall be stained with a permanent desert varnish product to mimic the color of the surrounding undisturbed hillside.
- m. At least one tree shall be installed with irrigation on each residential lot. Trees and irrigation shall be shown on each building permit application for a dwelling.
- n. Street trees shall be installed as shown in the application materials. All landscaping shall be maintained in accordance with the provisions found in Section 110.412.75, Maintenance. A three-year maintenance plan shall be submitted by a licensed landscape architect registered in the State of Nevada to the Planning and Building Division, prior to a Certificate of Occupancy. The plan shall be wet-stamped.
- o. When adjacent to or across a street from residential development in existence as of the final adoption of this plan, provide a minimum 30-foot wide open-space buffer, containing a minimum 8-foot wide decomposed granite trail, on the perimeter AND maintain a minimum parcel size of 15,000 square feet for any parcel located on the perimeter; OR, provide for perimeter parcel sizes that match the existing residential parcels.
- p. Limit all dwellings to a single story located on the perimeter when adjacent to or across a street from residential development in existence as of the final adoption of this plan.
- q. In regulatory zones LDS 1; LDS 2; MDS 3 and MDS 4, new residential parcels shall not front on existing streets.
- r. Vary setbacks and driveway design.
- s. Construct no more than 25% of the total residential units in the same architectural elevation.
- t. Limit the use of block, concrete, or similar material to posts, pillars and similar uses when constructing fences and / or walls. These materials are not to be used for panel or wall sections. Plans for the maintenance of perimeter fences will be submitted with tentative map applications.
- u. Minimize the use of street lighting. Any lighting proposed must show how it is consistent with current best practice "dark-sky" standards. Exterior lighting fixtures mounted on the homes or units shall be no higher than the line of the first story eave or, where no eave exists, no higher than 15 feet above finished grade. Lights shall be shielded to prevent light spillage onto adjacent properties or streets.
- v. Establish landscape designs that emphasize the use of native vegetation, with non-native and atypical vegetation integrated sparingly into any landscaped area. Homebuilders must offer at least two separate xeriscape options.

- w. Conditions, covenants, and restrictions (CC&Rs), including any supplemental CC&Rs, shall be submitted to Planning and Building staff for review and subsequent forwarding to the District Attorney for review and approval. The final CC&Rs shall be signed and notarized by the owner(s) and submitted to Planning and Building with the recordation fee prior to the recordation of the final map. The CC&Rs shall require all phases and units of the subdivision approved under this tentative map to be subject to the same CC&Rs. Washoe County shall be made a party to the applicable provisions of the CC&Rs to the satisfaction of the District Attorney's Office. Said CC&Rs shall specifically address the potential for liens against the properties and the individual property owners' responsibilities for the funding of maintenance, replacement, and perpetuation of the following items, at a minimum:
 - Maintenance of public access easements, common areas, and common open spaces. Provisions shall be made to monitor and maintain, for a period of three (3) years regardless of ownership, a maintenance plan for the common open space area. The maintenance plan for the common open space area shall, as a minimum, address the following:
 - a. Vegetation management;
 - b. Watershed management;
 - c. Debris and litter removal;
 - d. Fire access and suppression; and
 - e. Maintenance of public access and/or maintenance of limitations to public access.
 - 2. All drainage facilities and roadways not maintained by Washoe County shall be privately maintained and perpetually funded by the homeowners association.
 - 3. All open space identified as common area on the final map shall be privately maintained and perpetually funded by the homeowners association. The deed to the open space and common area shall reflect perpetual dedication for that purpose. The maintenance of the common areas and related improvements shall be addressed in the CC&Rs to the satisfaction of the District Attorney's Office.
 - 4. The project and adjacent to undeveloped land shall maintain a fire fuel break of a minimum 30 feet in width until such time as the adjacent land is developed.
 - 5. Locating habitable structures on potentially active (Holocene) fault lines, whether noted on the recorded map or disclosed during site preparation, is prohibited.
 - 6. All outdoor lighting on buildings and streets within the subdivision shall be down-shielded.

- 7. No motorized vehicles shall be allowed on the platted common area.
- 8. Washoe County will not assume responsibility for maintenance of the private street system of the development nor will Washoe County accept the streets for dedication to Washoe County unless the streets meet those Washoe County standards in effect at the time of offer for dedication.
- 9. Mandatory solid waste collection.
- 10. Fence material (if any), height, and location limitations, and re-fencing standards. Replacement fence must be compatible in materials, finish and location of existing fence.
- 11. At least one tree shall be installed with irrigation on each residential lot. Trees and irrigation shall be shown on each building permit application for a dwelling.
- 12. Street trees shall be installed as shown in the application materials. All landscaping shall be maintained in accordance with the provisions found in Section 110.412.75, Maintenance. A three-year maintenance plan shall be submitted by a licensed landscape architect registered in the State of Nevada to the Planning and Building Division, prior to a Certificate of Occupancy. The plan shall be wet-stamped.
- 13. When adjacent to or across a street from residential development in existence as of the final adoption of this plan, provide a minimum 30-foot wide open-space buffer, containing a minimum 8-foot wide decomposed granite trail, on the perimeter AND maintain a minimum parcel size of 15,000 square feet for any parcel located on the perimeter; OR, provide for perimeter parcel sizes that match the existing residential parcels.
- 14. Limit all dwellings to a single story located on the perimeter when adjacent to or across a street from residential development in existence as of the final adoption of this plan.
- 15. Provide a statement regarding how the proposed design responds to the community input received during the tentative map review process must be made available to staff and the Planning Commission.
- 16. In regulatory zones LDS 1; LDS 2; MDS 3 and MDS 4, new residential parcels shall not front on existing streets.
- 17. Vary setbacks and driveway design.
- 18. Construct no more than 25% of the total residential units in the same architectural elevation.
- 19. Limit the use of block, concrete, or similar material to posts, pillars and similar uses. These materials are not to be used for panel or wall

- sections. Plans for the maintenance of perimeter fences will be submitted with tentative map applications.
- 20. Minimize the use of street lighting. Any lighting proposed must show how it is consistent with current best practice "dark-sky" standards. Exterior lighting fixtures mounted on the homes or units shall be no higher than the line of the first story eave or, where no eave exists, no higher than 15 feet above finished grade. Lights shall be shielded to prevent light spillage onto adjacent properties or streets.
- 21. Establish landscape designs that emphasize the use of native vegetation, with non-native and atypical vegetation integrated sparingly into any landscaped area. Homebuilders must offer at least two separate xeriscape options
- x. The common open space owned by the homeowners association shall be noted on the final map as "common open space" and the related deed of conveyance shall specifically provide for the preservation of the common open space in perpetuity. The deed to the open space and common area shall reflect perpetual dedication for that purpose. The deed shall be presented with the CC&Rs for review by Planning and Building staff and the District Attorney.
- y. Construction activities shall be limited to the hours between 7AM and 7PM on Mondays, Tuesdays, Wednesdays, Thursdays, Fridays and Saturdays. Construction activities shall be limited to the hours between 8AM and 5PM on Sundays.
- z. Address numbers shall be clearly marked on each dwelling and on the curb in front of each dwelling.
- aa. The applicant shall develop a Fence Plan that ensures that all fencing installed adjacent to existing development is durable, wind resistant, and obtain approval of the Fence Plan from Washoe County. Fencing materials may include metal posts, metal rails, pressure-treated posts, pressure-treated rails, or similar durable materials. Special consideration shall be given to post spacing and depth and appropriate bracing. Fence details shall be shown on all building permits for all dwellings.

Washoe County Engineering and Capital Projects

2. The following conditions are requirements of the Engineering Division (Traffic Engineer), which shall be responsible for determining compliance with these conditions.

Contact Name – Clara Lawson, PE, PTOE, Licensed Engineer, 775.328.3603

- a. Make a street connection between Fremont Way and the north section of the subdivision.
- b. Place speed humps or other traffic calming on Kess Way, Patrician Way and Palace Dr. both the new proposed sections and the existing streets to the satisfaction of the County Engineer

- c. Straighten out Deodar Way at the Lemmon Dr. intersection. Future alignment should be further north where Lemmon Dr. has less of a curve.
- d. Deodar Way should be constructed to either County or City of Reno standard, whichever is greater along the whole frontage of the property to the satisfaction of the County Engineer.
- e. Relocation of the existing 60' wide access easement for parcels 080-730-290 and 080-730-09 to the satisfaction of the County Engineer and affected property owners.
- 3. The following conditions are requirements of the Engineering Division (Land Development), which shall be responsible for determining compliance with these conditions.

Contact Name – Leo R. Vesely, PE, CFM, 775.328.2313

GENERAL CONDITIONS

- a. Final maps and final construction drawings shall comply with all applicable statutes, ordinances, rules, regulations, and policies in effect at the time of submittal of the tentative map or, if requested by the developer and approved by the applicable agency, those in effect at the time of approval of the final map.
- b. Prior to acceptance of public improvements and release of any financial assurances, the developer shall furnish to the water and sewer provider(s) and Engineering and Capital Projects Division a complete set of reproducible as-built construction drawings prepared by a civil engineer registered in the State of Nevada.
- c. The developer shall be required to participate in any applicable General Improvement District or Special Assessment District formed by Washoe County. The applicable County Department shall be responsible for determining compliance with this condition.
- d. The developer shall provide written approval from the U.S. Postal Service concerning the installation and type of mail delivery facilities. The system, other than individual mailboxes, must be shown on the project construction plans and installed as part of the onsite improvements. The County Engineer shall determine compliance with this condition.
- e. A complete set of construction improvement drawings, including an onsite grading plan, shall be submitted to the County Engineer for approval prior to finalization of any portion of the tentative map. Grading shall comply with best management practices (BMP's) and shall include detailed plans for grading and drainage on each lot, erosion control (including BMP locations and installation details), slope stabilization and mosquito abatement. Placement or disposal of any excavated material shall be indicated on the grading plan. The County Engineer shall determine compliance with this condition.
- f. All open space shall be identified as common area on the final map. A note on the final map shall indicate that all common areas shall be privately maintained and perpetually funded by the Homeowners Association. The County Engineer

- shall determine compliance with this condition. The maintenance of the common areas shall also be addressed in the CC&Rs to the satisfaction of the District Attorney's Office.
- g. Any existing easements or utilities that conflict with the development shall be relocated, quitclaimed, and/or abandoned, as appropriate. The County Engineer shall determine compliance with this condition.
- h. Any easement documents recorded for the project shall include an exhibit map that shows the location and limits of the easement in relationship to the project. The County Engineer shall determine compliance with this condition.
- i. All existing overhead utility lines shall be placed underground, except electric transmission lines greater than 100 kilovolts, which can remain above ground. The County Engineer shall determine compliance with this condition.
- j. With each affected final map, provide written approval from NV Energy for any improvements located within their easement or under their facilities. The County Engineer shall determine compliance with this condition.
- k. Appropriate easements shall be granted for any existing or new utilities, with each affected final map. This includes, but is not limited, to electrical lines, water lines, and drainage maintenance access. The County Engineer shall determine compliance with this condition
- Appropriate easements shall be granted to perpetuate/relocate existing access roads and easements. The County Engineer shall determine compliance with this condition.
- m. A design level geotechnical investigation with fault study shall be provided with the submittal of each final map.
- n. Cut slopes, fill slopes, and berms shall be setback from parcel lines and access easements in accordance with Washoe County Code Article 438. The County Engineer shall determine compliance with this condition.
- o. Slope easements shall be provided for areas of cut or fill that fall outside of the subdivision boundary.
- p. TMWA shall approve any grading in existing waterline easements and any proposed access road relocations.

DRAINAGE and STORM WATER DISCHARGE PROGRAM (COUNTY CODE 110.420 and 110.421)

q. The conditional approval of this tentative map shall not be construed as final approval of the drainage facilities shown on the tentative map. Final approval of the drainage facilities will occur during the final map review and will be based upon the final hydrology report.

- r. Prior to finalization of the first final map, a master hydrology/hydraulic report and a master storm drainage plan shall be submitted to the County Engineer for approval. The County Engineer shall determine compliance with this condition.
- s. Prior to finalization of any portion of the tentative map, a final, detailed hydrology/hydraulic report for that unit shall be submitted to the County Engineer. All storm drainage improvements necessary to serve the project shall be designed and constructed to County standards and specifications and/or financial assurances in an appropriate form and amount shall be provided. The County Engineer shall determine compliance with this condition.
- t. Any increase in stormwater runoff resulting from the development and based on the 5 year and 100 storm(s) shall be detained onsite. The County Engineer shall determine compliance with this condition.
- u. Standard reinforced concrete headwalls or other approved alternatives shall be placed on the inlet and outlet of all drainage structures, and grouted rock riprap shall be used to prevent erosion at the inlets and outlets of all culverts to the satisfaction of the Engineering and Capital Projects Division.
- v. The developer shall provide pretreatment for petrochemicals and silt for all storm drainage leaving the site to the satisfaction of the Engineering and Capital Projects Division.
- w. The Truckee Meadows Regional Stormwater Quality Management Program Construction Permit Submittal Checklist and Inspection Fee shall be submitted with each final map. The County Engineer shall determine compliance with this condition.
- x. In medians with irrigated landscaping adjacent to the curb, a subdrain system shall be installed a minimum of one foot behind the back face of curb to intercept drainage from the landscaping. The system shall be tied to the storm drain system or an acceptable alternative drainage system. The County Engineer shall determine compliance with this condition.
- y. Drainage swales that drain more than two lots are not allowed to flow over the curb into the street; these flows shall be intercepted by an acceptable storm drain inlet and routed into the storm drain system. The County Engineer shall determine compliance with this condition.
- z. A note on the final map shall indicate that all drainage facilities not maintained by Washoe County shall be privately maintained and perpetually funded by a homeowners association. As an alternative to a homeowners association, the developer may request the establishment of a County Utility Service Area under which fees would be paid for maintenance of the proposed storm drainage detention facility. The fee amount will be based on the additional service above that normally provided by the County to maintain new stormwater facilities dedicated by the developer (i.e., curb and gutter, drop inlets and piping). The County Engineer shall determine compliance with this condition. The maintenance and funding of these drainage facilities shall also be addressed in the CC&Rs to the satisfaction of the District Attorney's Office.

- aa. The maximum permissible flow velocity (that which does not cause scour) shall be determined for all proposed channels and open ditches. The determination shall be based on a geotechnical analysis of the channel soil, proposed channel lining and channel cross section, and it shall be in accordance with acceptable engineering publications/calculations. Appropriate linings shall be provided for all proposed channels and open ditches such that the 100-year flows do not exceed the maximum permissible flow velocity. The County Engineer shall determine compliance with this condition.
- bb. All slopes steeper than 3:1 shall be mechanically stabilized to control erosion. As an alternative to riprap, an engineered solution (geofabric, etc.) may be acceptable. The County Engineer shall determine compliance with this condition.
- cc. Drainage easements shall be provided for all storm runoff that crosses more than one lot. The County Engineer shall determine compliance with this condition.
- dd. Maintenance access roadways and drainage easements shall be provided for all existing and proposed drainage facilities. All drainage facilities located within Common Area shall be constructed with an adjoining minimum 12' wide gravel access road. Maintenance access road shall be provided to the bottom of proposed detention basins as well as over County owned and maintained storm drainage facilities. County Engineer shall determine compliance with this condition.
- ee. The project shall mitigate the increased stormwater volume produced from the development based on the 100 year–10 day storm event. Alternatives for mitigation include on-site retention with infiltration, excavation of material within or adjacent to the existing flood zone creating additional effective flood volume, or, other means subject to approval by the County Engineer. For on-site storm water retention to be approved, the engineer must demonstrate through appropriate analyses (which may include, but not be limited to, geotechnical investigation, groundwater transport modeling, or other appropriate analysis) that infiltrated storm water runoff will not be transmitted to Swan Lake via groundwater. Excavations for storm water retention basins shall not be located within the 100-year floodplain or within the groundwater table or groundwater table which could be expected to occur during flood conditions.
- ff. The project shall mitigate the loss of Swan Lake flood pool volume and flood pool area for any portion of the development where fill is placed within areas located at or below the current FEMA designated 100-year water surface elevation or future revised 100-year flood plain elevation approved by the County Engineer. Mitigation of lost flood pool area shall provide at least equivalent storm water volume lost through evaporation.
- gg. A note shall be added to the final map and similar language contained with the project CC&R's stating that owners of parcels created by final map within this development shall not protest the formation of a Storm Water Utility District, Flood Control District, Special Assessment District or other funding mechanism which is approved and created for the purpose of storm water and/or flood water management.

- hh. The FEMA 100-year floodplain shall be shown on the final map and grading plan to the satisfaction of the County Engineer. All grading and construction in these areas shall be in conformance with the Washoe County Code Article 416.
- ii. Offsite drainage and common area drainage draining onto residential lots shall be perpetuated around the residential lots and drainage facilities capable of passing a 100-year storm shall be constructed with the subdivision improvements to perpetuate the storm water runoff to improved or natural drainage facilities. The maintenance of these drainage facilities shall be addressed in the CC&Rs to the satisfaction of the District Attorney's Office. The County Engineer shall determine compliance with this condition.
- jj. Prior to the finalization of the first final map, a maintenance and operation plan for the maintenance of the projects detention/retention basins shall be developed in accordance with the Washoe County Code Article 421.

TRAFFIC AND ROADWAY (COUNTY CODE 110.436)

- kk. All roadway improvements necessary to serve the project shall be designed and constructed to County standards and specifications and/or financial assurances in an appropriate form and amount shall be provided. The County Engineer shall determine compliance with this condition.
- II. Street names shall be reviewed and approved by the Regional Street Naming Coordinator.
- mm. Proposed landscaping and/or fencing along street rights-of-way and within median islands shall be designed to meet American Association of State Highway and Transportation Officials (AASHTO) sight distances and safety guidelines. No tree shall overhang the curb line of any public street. The County Engineer shall determine compliance with this condition.
- nn. For any utilities placed in existing County streets, the streets shall be repaired to the satisfaction of the County Engineer. At a minimum, this will require full depth removal and replacement of asphalt for half the street width, or replacement of non-woven pavement reinforcing fabric with a 2" asphalt overlay for half the street width. Type II slurry seal is required for the entire street width with either option. Full width street improvements may be required if the proposed utility location is too close to the centerline of the existing street.
- oo. Streetlights shall be constructed to Washoe County standards at locations to be determined at the final design stage. The County Engineer shall determine compliance with this condition.
- pp. AASHTO clear zones shall be determined for all streets adjacent to retaining walls or slopes steeper than 3:1. If a recoverable or traversable clear zone cannot be provided, an analysis to determine if barriers are warranted shall be submitted for approval. The County Engineer shall determine compliance with this condition.
- qq. All retaining walls that are within the slope failure wedge from Washoe County right-of-way shall be constructed of reinforced masonry block or reinforced

concrete and designed by an engineer licensed in the State of Nevada. The County Engineer shall determine compliance with this condition. The maintenance of the retaining walls shall be by Homeowners Association and the CCR's shall clearly identify the HOA's maintenance responsibilities of retaining walls

- rr. No retaining walls that retain soil from the County right-of-way shall be located within a plowed snow storage easement. The County Engineer shall determine compliance with this condition.
- ss. No direct access from individual lots shall be allowed onto Lemmon Drive, Deodar Way and Estates Road.
- tt. Deodar Way shall be constructed to residential collector standards.
- uu. Deodar Way shall be constructed to half street improvements from Street 'A' to Estates Road.
- vv. Appropriate curve warning signs and/or a lower speed limit shall be determined and posted on all horizontal roadway curves that do not meet the standard Washoe County 25-mile per hour design speed. The minimum centerline radius allowed shall be 100'. The County Engineer shall determine compliance with this condition.
- ww. Appropriate transitions shall be provided between the existing and proposed improvements at all proposed street connections. This may include removal of existing pavement. The County Engineer shall determine compliance with this condition.
- xx. A note shall be added to the final map and similar language contained with the project CC&R's stating that access to the site may be limited during flood events to emergency access routes.
- yy. Provide a minimum permanent paved emergency access road along Deodar or other approved alignment extending to Arkansas Drive which will allow for ingress and egress in the event of Lemmon Drive closure.
- 4. The following conditions are requirements of the Engineering Division (Utilities), which shall be responsible for determining compliance with these conditions.

Contact Name – Timothy Simpson, P.E., 775.954.4648

- a. The applicant shall conform to all conditions imposed by intergovernmental agreements required to provide sewer service to the subject project, and, if required, be a party to any such agreements.
- b. All fees shall be paid or deferred in accordance with Washoe County Ordinance prior to the approval of each final map.
- c. Improvement plans shall be submitted and approved by CSD prior to approval of the final map. They shall be in compliance with Washoe County Design

- Standards and be designed by a Professional Engineer licensed to practice in the State of Nevada.
- d. The applicant shall submit an electronic copy of the street and lot layout for each final map at initial submittal time. The files must be in a format acceptable to Washoe County.
- e. The applicant shall construct and/or provide the financial assurance for the construction of any on-site and off-site sanitary sewer collection systems prior to signature on each final map. The financial assurance must be in a form and amount acceptable to the CSD.
- f. Approved improvement plans shall be used for the construction of on-site and off-site sanitary sewer collection system. The CSD will be responsible to inspect the construction of the sanitary sewer collection system.
- g. The sanitary sewer collection system must be offered for dedication to Washoe County along with the recordation of each final map.
- h. Easements and real property for all sanitary sewer collection systems and appurtenances shall be in accordance with Washoe County Design Standards and offered for dedication to Washoe County along with the recordation of each final map.
- i. A master sanitary sewer report for the entire tentative map shall be prepared and submitted by the applicant's engineer at the time of the initial submittal for the first final map which addresses:
 - i. The estimated sewage flows generated by this project;
 - ii. Projected sewage flows from potential or existing development within tributary areas;
 - iii. The impact on capacity of existing infrastructure;
 - iv. Slope of pipe, invert elevation and rim elevation for all manholes; and
 - v. Proposed collection line sizes, on-site and off-site alignment, and half-full velocities.
- j. No Certificate of Occupancy will be issued until all the sewer collection facilities necessary to serve each final map have been completed, accepted and engineer prepared as-built drawings are delivered to the utility. As-built drawings must be in a format acceptable to Washoe County.
- k. No permanent structures (including rockery or retaining walls, building's, etc.) shall be allowed within or upon any County maintained utility easement.
- I. A minimum 30-foot sanitary sewer and access easement shall be dedicated to Washoe County over any facilities not located in a dedicated right of way.
- m. A minimum 12-foot wide all weather sanitary sewer access road shall be constructed to facilitate access to off-site sanitary sewer manholes.

- n. The developer will be responsible to fund the design and construction of major infrastructure such as pump structures, controls, telemetry and appurtenances, lift stations, force mains, sewer mains, interceptor and wastewater treatment facilities necessary to accommodate the project. However, the actual design will be the responsibility of the CSD. Prior to initiation of design the Developer shall pay the estimated design costs to Washoe County. The CSD may either provide such design in-house, or select an outside consultant. When an outside consultant is to be selected, the CSD and the Developer shall jointly select that consultant.
- o. The CSD shall reserve the right to over-size or realign the design of infrastructure to accommodate future development as determined by accepted engineering calculations. Funding shall be the responsibility of Washoe County. Washoe County shall either participate monetarily at the time of design and/or shall credit an appropriate dollar amount to the Developer at the time of recordation of the subdivision map.

Washoe County Health District

5. The following conditions are requirements of the Health District, which shall be responsible for determining compliance with these conditions. The District Board of Health has jurisdiction over all public health matters in the Health District. Any conditions set by the Health District must be appealed to the District Board of Health.

Contact Name – James English, 775.328.24.34, jenglish@washoecounty.us

- a. Prior to any final grading or other civil site improvements, a complete water system plan and Water Project submittal for the referenced proposal must be submitted to Health District. The plan must show that the water system will conform to the State of Nevada Design, Construction, Operation and Maintenance Regulations for Public Water Systems, NAC Chapter 445A, and the State of Nevada Regulations Governing Review of Plans for Subdivisions, Condominiums, and Planned Unit Developments, NAC 278.400 and 278.410.
 - i. The application for a Water Project shall conform to the requirements of NAC 445A.66695.
 - ii. Two copies of complete construction plans are required for review. All plans must include an overall site plan, additional phases that will eventually be built to indicate that the water system will be looped, all proposed final grading, utilities, and improvements for the proposed application.
- b. Mass grading may proceed after approval of the Tentative Map and after a favorable review by this Health District of a grading permit application.
 - i. The final map submittal shall include a Truckee Meadows Water Authority annexation and discovery with the mass grading permit.
- c. Improvement plans for the water system may be constructed prior to final map submittal only after Water Project approval by this Health District.

- For improvement plans approved prior to final map submittal, the Developer shall provide certification by the Professional Engineer of record that the improvement plans were not altered subsequent to final map submittal.
- d. Any changes to previously approved improvement plans made prior to final map submittal shall be resubmitted to this Health District for approval per NAC 278.290 and NAC 445A.66715.
- e. The WCHD requires the following to be submitted with the final map application for review and approval:
 - i. Construction plans for the development must be submitted to this Health District for approval. The construction drawings must conform to the State of Nevada Regulations Concerning Review of Plans for Subdivisions, Condominiums and Planned Unit Developments, and any applicable requirements of this Health District.
- f. Prior to approval of a final map for the referenced project and pursuant to NAC 278.370, the developer must have the design engineer or a third person submit to the satisfaction this Health District an inspection plan for periodic inspection of the construction of the systems for water supply and community sewerage. The inspection plan must address the following and be included with the final map submittal:
 - The inspection plan must indicate if an authorized agency, city or county is performing inspection of the construction of the systems for water supply and community sewerage;
 - ii. The design engineer or third person shall, pursuant to the approved inspection plan, periodically certify in writing to this Health District that the improvements are being installed in accordance with the approved plans and recognized practices of the trade;
 - iii. The developer must bear the cost of the inspections; and
 - iv. The developer may select a third-person inspector but the selection must be approved by the Health District or local agency. A third-person inspector must be a disinterested person who is not an employee of the developer.
- g. Prior to final map approval, a "Commitment for Service" letter from the sewage purveyor committing sewer service for the entire proposed development shall be submitted to this Health District. The letter must indicate that the community facility for treatment will not be caused to exceed its capacity and the discharge permit requirements by this added service, or the facility will be expanded to provide for the added service.
 - i. A copy of this letter must be included with the final map submittal.

- h. Prior to final map approval, a "Commitment for Water Service" letter from the water purveyor committing adequate water service for the entire proposed development must be submitted to this Health District.
 - i. A copy of this letter must be included with the final map submittal.
- The final map submittal must include a letter from Nevada Division of Environmental Protection to the Health District certifying their approval of the final map.
- j. The final map application packet must include a letter from Division of Water Resources certifying their approval of the final map.
- k. Pursuant to NAC 278.360 of the State of Nevada Regulations Governing Review of plans for Subdivision, Condominiums, and Planned Unit Developments, the development of the subdivision must be carried on in a manner which will minimize water pollution.
 - Construction plans shall clearly show how the subdivision will comply with NAC 278.360.
- I. Prior to approval of the final map, the applicant must submit to the Health District the final map fee.
- m. All grading and development activities must be in compliance with the DBOH Regulations Governing the Prevention of Vector-Borne Diseases.

*** End of Conditions ***

Exhibit B



North Valleys Citizens Advisory Board

MEMORANDUM

Date: February 12, 2018

To: Roger Pelham, Washoe County Planner

Re: Washoe County Tentative Map Case Number WTM18-001 (Lemon Valley Heights)

From: Misty Moga, Recording Secretary

The following is an excerpt from the North Valleys Verdi Citizen Advisory Board on March 13, 2017.

6.B. Washoe County Tentative Map Case Number WTM18-001 (Lemon Valley Heights)- Request for community feedback, discussion and possible action to forward community and Citizen Advisory Board comments to Washoe County staff on a proposal for a tentative map to allow the subdivision of a 35.85 acre parcel into a 32 lot subdivision with family residential lots ranging in size from 4,500 to 17,206 square feet.

- Applicant / Property Owner: JDS LLC/Derek Larson, Jennifer Jory and Surinder Preet
- Applicant's Representative: Karen Downs, Manhard Consulting, 775-746-350, kdowns@manhard.com
- Location: 1200 Estates Road, Lemon Valley (around Lemmon Drive, Deodar Way and Estates Road and the area continues in a southwest direction behind the existing residential subdivision to Vernoulli Street.)
- Assessor's Parcel Number(s): 080-635-01,02; 080-730-35; 080-730-21; 552-210-07
- Staff: Senior Planner Roger Pelham, 775-328-3622, rpelham@washoecounty.us
- Reviewing Body: Tentatively scheduled for Planning Commission, March 6, 2018.

Chris Baker, project representative gave a project overview

- Proposing development on MDS
- 128 total acres with 90 acres of open space
- 206 dwelling units proposed
- Chris spoke about Hydrology the developers looked for additional storage for retention/detention basins. 7 basins.
- He said they aren't doing the bare minimum. He said they are proud from a hydrology stand point.
- Public outreach: neighborhood meetings, notifications
- Pre-development flows: 23 acre feet of volume goes to Swan Lake
- Post-development flows: Reduce by 40%, 14 acre feet volume of water would flow into Swan Lake
- The development would offset adjacent problems of flows
- No post development flows increase and it will help with other development issues.
- Cutting the CFS flows in the ditch.
- Working with Cardo to develop the hydrology study
- Meets the Lemmon Valley modifier.
- No parcel will be smaller than the adjacent parcel.
- Same size properties next to each other.
- Significant open space, retention/detention. Smaller lots are moved away from current development.
- Perpetuating access from nearby neighborhoods. There will be dedicated access to adjacent neighborhoods.
- Homeowners association will maintain the retention/detention basins

Public Comment:

Sandi McCue said this proposed development is behind them. She said she disagrees with the fact the road dead ends. It's heavily used to go into Golden Valley. She is concerned about Kess Way. She said was concerned about the 8 foot setbacks will be reduced to 5 feet. She said they are concerned about congestion. There is a utility access alley, and a lot of time was spent making RV parking. There won't be access on the alley. She said we want to maintain rural, RV parking. She asked if instead of moving lot 86 north, move it south instead. She said they have been maintaining the access alley.

Lori Beach said she is concerned about the infrastructure to the schools. 206 houses could mean 2 additional kids from each home going to the schools. They are already overcrowded, poorly rated school. Traffic is still going to be an issue. Additional 416 cars will be on the the highway. Swan Lake will be full.

Leona Galau asked a question about open space. She said its open space because it's not buildable. She said she rides her horses back there. Chris said Deodar will be paved. She said they recreate through those current retention basin and those won't do anything. She said they live in valleys and all the shit rolls down hill. She said she is concerned about traffic.

Tammy Holt-Still said the open space is unbuildable. She spoke about major flooding issues. Deodar isn't flooded because of the barriers. They are proposing to connect to a sewer plant that is already sunk.

Chuck Suter said the part of Deodar is rough when Lemmon Drive is closed. He said he was told by someone at County that they gave Lemmon Drive to Reno. He said rough roads require 4-wheel drive and become a river bed. There will be a lot of water down that natural watershed.

Rich Sasek asked about open space. He asked how much is dedicated that can be developed. Chris said it's currently designated as GR. Chris showed on the map what was developable. Identified spaces less than 15% slope. He asked about dark skies, and Chris said there won't be a street light.

Chris answered the public's questions.

- He said he can address issues with access and work with current neighbors on the easement.
- He said as far as setbacks, MDS setbacks of 20 feet will be maintained, 8 feet is the side setback and will be proposed to be 5 feet in order for lots to have bigger pads.
- Chris addressed concerns with Patrician and Kess. Majority of traffic will go to Patrician. He said the goals is to split up the traffic.
- Schools: North Valleys high isn't over crowded. The outbuilding classrooms aren't counted in their capacity. O'Brien is least crowded school in the District. Lemmon Valley elementary is overcrowded and looking for a new school site and expect in 2020-21 are expected to build a new site.
- Traffic: Patrician, Palace, Deodar are operating at A, B and C grade. He said this won't push the traffic into a D category. He said they haven't generated a staff report with conditions yet.
- Open Space: There is a significant amount of developable properties that are dedicated as open space.
- Sewer: design to Lemmon Valley plant; capacity is from buck street improvements. They are doing lift station improvements. He said they design to what is currently in place. The short term plans will allow buck street plant to allow capacity.
- City boundaries: City boundary is bordering property. Annexation was possible. This is the geographical line.
- Flooding: He said hydrology is designed to work. There will be 7 basins with additional properties off site for 3 additional basins.

Board member comments:

- Jean Harris asked about density. Chris said 1.6 homes per acre. 128 total acres with green space. 6,500 square feet average lot size. 6 homes to the acre.
- Teresa Aquila asked about Lemmon Valley residents. Chris said they were fine with the southern portion but issue with northern or vice versa. She asked about compliance with flooding. Chris said yes, they are complying with requirements. Traffic studies were conducted. Chris said scopes are included in traffic study. Intersections are already taking place at A, B,C. When they are scoped, they incorporate other projects in the works.
- Ray Lake said he would like to hear about the sewer concerns.
- Chris said as far as schools crowding: You child may be required to go to a school they currently zoned for.
- Roger Edwards said he was impressed to hear the reduction in the flooding into Swan Lake. He said in Golden Valley, we have been fighting traffic for 25 years. It has to get a level of F before it can be discussed. He said this development won't get to a level of F. All development increases traffic. It's a minimal pain.

MOTION: Roger Edwards moved to recommend approval. Teresa Aquila seconded. Jean Harris opposed. Motion carries 4 to 1.

Exhibit C WTM18-001 Agency Comments and Conditions

From: O'Connor, Tim
Sent: Monday, January 22, 2018 1:38 PM
To: Pelham, Roger
Subject: Lemmon Valley Heights
While the Sheriff's Office Patrol Divi

While the Sheriff's Office Patrol Division has no particular concerns with the Lemmon Valley Heights project, it is fair to anticipate the project will bring additional traffic related issues and calls for service from the new residents. As there is no trigger point or requirement to add law enforcement as a population increases, the Sheriff's Office will be further stretched to provide for the safety and needs of the community with its existing personnel.

Captain Tim O'Connor
Washoe County Sheriff's Office
Patrol Division
775-328-3354

PRIDE - Professionalism, Respect, Integrity, Dedication, Equality

From: Marc Rohus <Marc.Rohus@greatbasinwaterco.com> Sent: Tuesday, January 23, 2018 11:16 AM Pelham, Roger; Stark, Katherine Cc: Emerson, Kathy; James T. Eason; Tim Scheidt RE: January Agency Review Memo Subject: Hi Roger, We have reviewed Item 3 and it has been determined that the proposed project is not within Great Basin Water Co.'s service boundary/territory that we service. We have no additional comments to add. Thank you, Marc Rohus Area Manager - Great Basin Water Co. (Northern Nevada) Spring Creek Office: 775-753-4437 Reno Office: 775-337-1001 Cell: 775-397-8371 (Preferred) marc.rohus@greatbasinwaterco.com

Exhibit C WTM18-001

Agency Comments and Conditions



WASHOE COUNTY

COMMUNITY SERVICES DEPARTMENT Engineering and Capital Projects Memorandum

1001 EAST 9TH STREET PO BOX 11130 RENO, NEVADA 89520-0027 PHONE (775) 328.3600 FAX (775) 328.3699

To: Roger Pelham, Senior Planner

Leo Vesley, PE, Licensed Engineer

From: Clara Lawson, PE, PTOE, Licensed Engineer

CC: Kris Klein, PE, Senior Engineer

Dwayne Smith, PE, Division Director

Date: January 24, 2018

Re: Lemmon Valley Heights Conditions of Approval

My recommendations for approval for the above subdivision are:

- Make a street connection between Fremont Way and the north section of the subdivision.
- Place speed humps or other traffic calming on Kess Way Patrician Way and Palace Dr. both the new proposed sections and the existing streets to the satisfaction of the County Engineer
- Straighten out Deodar Way at the Lemmon Dr. intersection. Future alignment should be further north where Lemmon Dr. has less of a curve.
- Deodar Way should be constructed to either County or City of Reno standard, whichever is greater along the whole frontage of the property to the satisfaction of the County Engineer.
- Relocation of the existing 60' wide access easement for parcels 080-730-290 and 080-730-09 to the satisfaction of the County Engineer and affected property owners.







WWW.WASHDECOUNTY.US



25 January, 2018

Mr. Roger Pelham, MPA, Senior Planner
Washoe County Community Services Department
Planning and Building Division
1001 East 9th Street
P.O. Box 11130
Reno, NV 89520

RE: WTM18-001 (Lemon Valley Heights)

Dear Mr. Pelham,

206 new single-family residential units will impact Washoe County School District facilities. This project is currently zoned for the following schools:

Lemmon Valley Elementary School

- Estimated project impact = 55 new ES students (206 single-family units x .269 ES students per unit)
- Base Capacity = 699
- 2017-2018 Enrollment = 617
- % of Base Capacity = 88%
- 2017-2018 Enrollment with PROJECT = 672
- % of Base Capacity with PROJECT = 96%
- Overcrowding Strategies:
 - Lemmon Valley ES has 2 portable buildings (4 classrooms) in use that provide temporary space for an additional 100 students.
 - Per WCSD-adopted Policy 6111, most elementary schools will transition to a multi-track year-round schedule^a when their enrollment reaches 120% of capacity.
 - Assignment to the closest elementary school with available capacity may be used for students in this development.

O'Brien Middle School



Exhibit C WTM18-001

Agency Comments and Conditions

- Estimated project impact = 10 new MS students (206 single-family units x .047 MS students per unit)
- Base Capacity = 1,025
- 2017-2018 Enrollment = 808
- % of Base Capacity = 78%
- 2017-2018 Enrollment with PROJECT = 818
- % of Base Capacity with PROJECT = 80%
- Overcrowding Strategies:
 - The O'Brien MS property may be able to accommodate portable classrooms if necessary and if funding for the units is available.
 - Per adopted District Policy 6111, most middle schools will be converted to a double session^b calendar when enrollment exceeds 120% of capacity.
 - Assignment to the closest middle school with available capacity may be used for students in this development.

North Valleys High School

- Estimated project impact = 16 new HS students (206 single-family units x .078 HS students per unit)
- Base Capacity = 2,061
- 2017-2018 Enrollment = 2,032
- % of Base Capacity = 99%
- 2017-2018 Enrollment with PROJECT = 2,048
- % of Base Capacity with PROJECT = 99%
- Overcrowding Strategies:
 - North Valleys HS has 4 portable units (8 classrooms) in place that provide temporary space for an additional 200 students.
 - Per adopted District Policy 6111, high schools will convert to a double session calendar when enrollment exceeds 120% of capacity.
 - Assignment to the closest high school with available capacity may be implemented for students in this development.

Three things to know as we move forward to address overcrowding and repairs:

- Overcrowding and needed repairs will be addressed as quickly as possible, but solutions will take time. The District's problems with overcrowding and backlogged repair needs are the result of more than a decade without adequate capital funding, and will not be solved overnight.
 - We should be able to avoid Double Sessions at middle and high schools.
 - We cannot avoid Multi-Track at the elementary level, but will work to eliminate it as quickly as possible.
- 2. We want to hear from you. Capital projects must first be approved by an independent group of community members, and only then go to the school district's Board of Trustees. All discussions take place in open, public meetings. The community is invited and encouraged to attend these meetings and give input there, through our online form, or by contacting Riley Sutton, our community outreach person on these issues, at 348-0278 or rsutton@washoeschools.net.
- 3. Transparency is a top priority. Past spending and future projects are posted on our <u>Data Gallery</u> (http://datagallery.washoeschools.net/). Capital projects follow the public bidding process, which can also be viewed there. We will continue to develop these tools as we go forward to further engage the public in the work we are doing. If you have an idea for other information you would like us to present or ways we could better present current information, please let us know

Definitions:

- a) Multi-Track Year-Round Calendar (MTYR): The school is divided into four groups ("tracks") which start and end the school year on different dates, with only three tracks attending school at any one time. This can decrease overcrowding by as much as 25%.
- b) Double Sessions: Two "schools" are operated out of one building; the school is divided into two separate groups which start and end the day at different times, with no overlap. Double Sessions have not been done in WCSD for over 30 years; all details are still in process in terms of exact start and end times, division of the school, and more. Other school districts in Nevada, which have more recent experience with Double Sessions, can the first high school session from 5:55am to 11:55am and the second session can from approximately 12:00 p.m. to 6:00 p.m. Double Sessions can relieve overcrowding by as much as 50%.

Thank you for the opportunity to comment.

Mike Boster

Mike Boster School Planner 14101 Old Virginia Road Reno NV USA 89521 Washoe County School District Capital Projects 775.789.3810 mboster@washoeschools.net



WASHOE COUNTY

COMMUNITY SERVICES INTEGRITY COMMUNICATION SERVICE

P.O. Box 11130 Reno, Nevada 89520-0027 Phone: (775) 328-3600 Fax: (775) 328-3699

January 30, 2018

TO: Roger Pelham, MPA, Senior Planner, CSD, Planning & Development Division

FROM: Vahid Behmaram, Water Management Planner Coordinator, CSD

SUBJECT: Tentative Subdivision Map Case Number WTM18-001 (Lemmon Valley Heights)

Project description:

A 206-lot single-family residential, common open space subdivision. Lot sizes are proposed to range from a minimum size of 4,500 square feet (± .10 acres) to a maximum size of 17,206 square feet (± .39 acres) with an average size of 6,540 square feet (± .15 acres).

Project Location: 1200 Estates Road, adjacent to, and south of, the intersection of Lemmon Drive and Deodar Way, extending south to Bernoulli Street, in the Lemmon Valley area. Assessor's Parcel Number(s): 080-635-01, 080-635-02, 080-730-35, 080-730-21, and 552-210-07

The Community Services Department (CSD) offers the following Water Rights conditions and for comments regard this tentative map:

- There are no water rights conditions or comments for approval.
- 2) Following the possible approval of the tentative subdivision map, the potential future project will require water supply and sewer service which in turn will require the expansion of water and sewer services and annexation to TMWA service area. This project is located within Washoe County sewer service area.
- Application indicates TMWA discovery process completed.



 From:
 Patrick Mohn

 To:
 Pelham. Roger

 Cc:
 Emerson. Kathy

Subject: RE: January Agency Review Memo-Tentative Map Lemmon Valley Heights WTM18-001

Date: Tuesday, January 30, 2018 3:38:44 PM

Attachments: image003.pnq

Roger,

When the actual Tentative Map is submitted (with fees) for this project, the NDEP will do detailed review and will provide a formal recommendation to Washoe County.

I performed a cursory review of the sanitary sewer report. The NDEP is encouraged that the developer intends to obtain a connection to the sanitary sewer system and sewage treatment plant, despite the uncertainty in the existing and future capacity at the Lemmon Valley WWTP. Just to let you know, the NDEP will not consider the approval of subdivisions proposing individual septics in Lemmon Valley, due to shallow groundwater conditions and flooding potential.

The NDEP will require an "Intent-to-Serve" letter for sewer from Washoe County for review at the Tentative Map level. For Final Map review, the NDEP will require a formal Will Serve for sewer and water.

Regards,

Pat



Patrick A. Mohn, M.Sc., P.E.
UIC Compliance Coordinator
Bureau of Water Pollution Control (BWPC)
Nevada Division of Environmental Protection
901 South Stewart Street, Suite 4001
Carson City, NV 89701
p: 775.687.9419 fax: 775.687.4684
pmohn@ndep.nv.gov



STATE OF NEVADA

Department of Conservation & Natural Resources

Brian Sandoval, Governor Bradley Growell, Director Gree Lovato, Administrator

February 02, 2018

Chad Westom District Health P.O. Box 11130 Reno, NV 89520 RECEIVED

FEB 0.8 2018

WASHOE COUNTY
COMMUNITY DEVELOPMENT

Re: Tentative Map - Lemmon Valley Heights 206 in lots Washoe County

Dear Mr. Westom:

The Nevada Division of Environmental Protection (NDEP) has reviewed the above referenced subdivision and recommends denial of said subdivision with respect to water pollution and sewage disposal.

Further review of the Tentative Map requires submittal of the following:

 To further process this submittal the NDEP requires an intent to serve or will serve letter from the municipal sewer service provider.

If you have any questions regarding this letter please contact me at (775) 687-9417 or tadams@ndep.nv.gov.

Sincerely.

Taylor Adams

Technical Services Branch

Bureau of Water Pollution Control

cc:

Comprehensive Planning P.O. 11130 Reno, NV 89520

Washoe County Department of Water Resources Utility Division, P.O. Box 11130 Reno, NV 89520 Engineer: Manhard Consulting 9850 Double R Blvd Ste. 101 Reno NV 89521

Control No. 11662

901 S. Stewart Street, Suite 4001 • Carson City, Nevada 89701 • p: 775.687.4670 • f: 775.687.5856 • ndep.nv.gov



WASHOE COUNTY

COMMUNITY SERVICES DEPARTMENT

1001 EAST 9™ STREET PO BOX 11130 RENO, NEVADA 89520-0027 PHONE (775) 328-3600 FAX (775) 328.3699

January 30, 2018

To: Roger Pelham, MPA, Senior Planner

From: Timothy Simpson, P.E., Licensed Engineer

Subject: WTM18-001 - Lemmon Valley Heights Tentative Map

The Community Services Department (CSD) has reviewed the subject application and has the following comments:

- The Applicant is proposing to develop a 206-lot subdivision. The proposed project is located on approximately 128.5 acres at the east end of Patrician Drive, Kess way, and Palace Drive as well as the southwest corner of Deodar Way and Estates Road. The parcel numbers include the following: 080-635-01, 080-635-02, 080-730-21, 080-730-35 and 552-210-07.
- 2. Sanitary sewer service will be provided by Washoe County.

The Community Services Department (CSD) recommends approval provided the following conditions are met:

- The applicant shall conform to all conditions imposed by intergovernmental agreements required to
 provide sewer service to the subject project, and, if required, be a party to any such agreements.
- All fees shall be paid or deferred in accordance with Washoe County Ordinance prior to the approval of each final map.
- Improvement plans shall be submitted and approved by CSD prior to approval of the final map. They shall be in compliance with Washoe County Design Standards and be designed by a Professional Engineer licensed to practice in the State of Nevada.
- The applicant shall submit an electronic copy of the street and lot layout for each final map at initial submittal time. The files must be in a format acceptable to Washoe County.
- The applicant shall construct and/or provide the financial assurance for the construction of any on-site and off-site sanitary sewer collection systems prior to signature on each final map. The financial assurance must be in a form and amount acceptable to the CSD.
- Approved improvement plans shall be used for the construction of on-site and off-site sanitary sewer collection system. The CSD will be responsible to inspect the construction of the sanitary sewer collection system.
- The sanitary sewer collection system must be offered for dedication to Washoe County along with the recordation of each final map.







WWW WASHOFCOUNTY US

Memo to: Roger Pelham

WTM18-001 - Lemmon Valley Heights Subject:

Date: January 30, 2018

Page:

- 8. Easements and real property for all sanitary sewer collection systems and appurtenances shall be in accordance with Washoe County Design Standards and offered for dedication to Washoe County along with the recordation of each final map.
- 9. A master sanitary sewer report for the entire tentative map shall be prepared and submitted by the applicant's engineer at the time of the initial submittal for the first final map which addresses:
 - a. the estimated sewage flows generated by this project,
 - b. projected sewage flows from potential or existing development within tributary areas,

 - the impact on capacity of existing infrastructure,
 slope of pipe, invert elevation and rim elevation for all manholes,
 - e. proposed collection line sizes, on-site and off-site alignment, and half-full velocities.
- 10. No Certificate of Occupancy will be issued until all the sewer collection facilities necessary to serve each final map have been completed, accepted and engineer prepared as-built drawings are delivered to the utility. As-built drawings must be in a format acceptable to Washoe County.
- 11. No permanent structures (including rockery or retaining walls, building's, etc.) shall be allowed within or upon any County maintained utility easement.
- 12. A minimum 30-foot sanitary sewer and access easement shall be dedicated to Washoe County over any facilities not located in a dedicated right of way.
- 13. A minimum 12-foot wide all weather sanitary sewer access road shall be constructed to facilitate access to off-site sanitary sewer manholes.
- 14. The developer will be responsible to fund the design and construction of major infrastructure such as pump structures, controls, telemetry and appurtenances, lift stations, force mains, sewer mains, interceptor and wastewater treatment facilities necessary to accommodate the project. However, the actual design will be the responsibility of the CSD. Prior to initiation of design the Developer shall pay the estimated design costs to Washoe County. The CSD may either provide such design in-house, or select an outside consultant. When an outside consultant is to be selected, the CSD and the Developer shall jointly select that consultant.
- The CSD shall reserve the right to over-size or realign the design of infrastructure to accommodate future development as determined by accepted engineering calculations. Funding shall be the responsibility of Washoe County. Washoe County shall either participate monetarily at the time of design and/or shall credit an appropriate dollar amount to the Developer at the time of recordation of the subdivision map.

WASHOE COUNTY HEALTH DISTRICT

ENHANCING QUALITY OF LIFE

January 23, 2018

Roger Pelham Washoe County Community Services Department 1001 E. Ninth Street, Bldg. A Reno, NV 89512

Dear Mr. Pelham:

The EMS Oversight Program received an email dated January 22, 2018, requesting a review of the January Agency Review Memo I regarding the Tentative Subdivision Map Case Number WTM18-001 (Lemmon Valley Heights).

Based on the documentation provided, it is not anticipated that there would be adverse impacts concerning EMS and access to healthcare services and facilities with the proposed 206 single family dwelling units. However, should you need a complete Environmental Impact Assessment, please contact the Washoe County Health District's Division of Environment Health Services at (775) 328-2434. This letter does not constitute a complete Environment Impact Assessment.

Advanced Life Support (ALS) fire and EMS services are provided by Truckee Meadows Fire Protection District and ALS ambulance services are provided by REMSA through a Franchise agreement with the Washoe County Health District. For the proposed location of the Lemmon Valley Heights subdivision, REMSA's Franchise response requirement for life-threating calls is 8 minutes and 59 seconds for 90 percent of calls.

There is one hospital within proximity to the proposed site of the Lemmon Valley Heights development, should residents require such services. The Renown Regional Medical Center is approximately 9.5 miles away from the proposed residential site. There are also several other acute care hospitals and healthcare resources available in Washoe County.

It is recommended that the address numbers are clearly marked on the curb and the structures so the residents can be quickly located by public safety agencies. Additionally, please ensure that all dwellings will meet ADA requirements, as appropriate.

Please feel free to contact me if you have any questions.

Sincerely,

Christina Conti

EMS Program Manager cconti@washoecounty.us

(775) 326-6042

EPIDEMIOLOGY AND PUBLIC HEALTH PREPAREDNESS

1001 East Ninth Street | P.O. Box 11130 | Reno, Nevada 89520

EPHP Office: 775-326-6055 | Fax: 775-325-8130 | washoecounty.us/health
Serving Reno, Sparks and all of Washoe County, Nevada. Washoe County is an Equal Opportunity Employer.





Washoe County COMMUNITY SERVICES DEPARTMENT

Engineering and Capital Projects Division

Date: January 31, 2018

To: Roger Pelham, Planning and Development Division

From: Leo R. Vesely, P.E., Engineering and Capitol Projects Division

Re: WTM18-001

APN 080-635-01 & 02, 080-730-21 & 35, 552-210-07

Lemmon Valley Heights (206 Lots)

Recommended Conditions of Approval

The following conditions of approval should be applied to this proposed project. Conditions in italics are standard Engineering Conditions.

GENERAL CONDITIONS

- Final maps and final construction drawings shall comply with all applicable statutes, ordinances, rules, regulations, and policies in effect at the time of submittal of the tentative map or, if requested by the developer and approved by the applicable agency, those in effect at the time of approval of the final map.
- Prior to acceptance of public improvements and release of any financial assurances, the
 developer shall furnish to the water and sewer provider(s) and Engineering and Capital Projects
 Division a complete set of reproducible as-built construction drawings prepared by a civil
 engineer registered in the State of Nevada.
- The developer shall be required to participate in any applicable General Improvement District or Special Assessment District formed by Washoe County. The applicable County Department shall be responsible for determining compliance with this condition.
- 4. The developer shall provide written approval from the U.S. Postal Service concerning the installation and type of mail delivery facilities. The system, other than individual mailboxes, must be shown on the project construction plans and installed as part of the onsite improvements. The County Engineer shall determine compliance with this condition.
- 5. A complete set of construction improvement drawings, including an onsite grading plan, shall be submitted to the County Engineer for approval prior to finalization of any portion of the tentative map. Grading shall comply with best management practices (BMP's) and shall include detailed plans for grading and drainage on each lot, erosion control (including BMP locations and installation details), slope stabilization and mosquito abatement. Placement or disposal of any excavated material shall be indicated on the grading plan. The County Engineer shall determine compliance with this condition.
- 6. All open space shall be identified as common area on the final map. A note on the final map shall indicate that all common areas shall be privately maintained and perpetually funded by the Homeowners Association. The County Engineer shall determine compliance with this condition.

1001 E. 9TH Street · P.O. Box 11130, Reno, Nevada 89520-0027 Phone (775) 328-2041 · Fax (775) 328-3699

The maintenance of the common areas shall also be addressed in the CC&Rs to the satisfaction of the District Attorney's Office.

- Any existing easements or utilities that conflict with the development shall be relocated, quitclaimed, and/or abandoned, as appropriate. The County Engineer shall determine compliance with this condition.
- Any easement documents recorded for the project shall include an exhibit map that shows the location and limits of the easement in relationship to the project. The County Engineer shall determine compliance with this condition.
- All existing overhead utility lines shall be placed underground, except electric transmission lines
 greater than 100 kilovolts, which can remain above ground. The County Engineer shall determine
 compliance with this condition.
- 10. With each affected final map, provide written approval from NV Energy for any improvements located within their easement or under their facilities. The County Engineer shall determine compliance with this condition.
- 11. Appropriate easements shall be granted for any existing or new utilities, with each affected final map. This includes, but is not limited, to electrical lines, water lines, and drainage maintenance access. The County Engineer shall determine compliance with this condition
- Appropriate easements shall be granted to perpetuate/relocate existing access roads and easements.
 The County Engineer shall determine compliance with this condition.
- A design level geotechnical investigation with fault study shall be provided with the submittal of each final map.
- 14. Cut slopes, fill slopes, and berms shall be setback from parcel lines and access easements in accordance with Washoe County Code Article 438. The County Engineer shall determine compliance with this condition.
- Slope easements shall be provided for areas of cut or fill that fall outside of the subdivision boundary.
- TMWA shall approve any grading in existing waterline easements and any proposed access road relocations.

17.

DRAINAGE and STORM WATER DISCHARGE PROGRAM (COUNTY CODE 110.420 and 110.421)

The following are drainage conditions of approval:

- The conditional approval of this tentative map shall not be construed as final approval of the drainage facilities shown on the tentative map. Final approval of the drainage facilities will occur during the final map review and will be based upon the final hydrology report.
- Prior to finalization of the first final map, a master hydrology/hydraulic report and a master storm drainage plan shall be submitted to the County Engineer for approval. The County Engineer shall determine compliance with this condition.
- 3. Prior to finalization of any portion of the tentative map, a final, detailed hydrology/hydraulic report for that unit shall be submitted to the County Engineer. All storm drainage improvements necessary to serve the project shall be designed and constructed to County standards and specifications and/or financial assurances in an appropriate form and amount shall be provided. The County Engineer shall determine compliance with this condition.

- Any increase in stormwater runoff resulting from the development and based on the 5 year and 100 storm(s) shall be detained onsite. The County Engineer shall determine compliance with this condition.
- Standard reinforced concrete headwalls or other approved alternatives shall be placed on the inlet and outlet of all drainage structures, and grouted rock riprap shall be used to prevent erosion at the inlets and outlets of all culverts to the satisfaction of the Engineering and Capital Projects Division.
- 6. The developer shall provide pretreatment for petrochemicals and silt for all storm drainage leaving the site to the satisfaction of the Engineering and Capital Projects Division.
- The Truckee Meadows Regional Stormwater Quality Management Program Construction Permit Submittal Checklist and Inspection Fee shall be submitted with each final map. The County Engineer shall determine compliance with this condition.
- 8. In medians with irrigated landscaping adjacent to the curb, a subdrain system shall be installed a minimum of one foot behind the backface of curb to intercept drainage from the landscaping. The system shall be tied to the storm drain system or an acceptable alternative drainage system. The County Engineer shall determine compliance with this condition.
- Drainage swales that drain more than two lots are not allowed to flow over the curb into the street; these flows shall be intercepted by an acceptable storm drain inlet and routed into the storm drain system. The County Engineer shall determine compliance with this condition.
- 10. A note on the final map shall indicate that all drainage facilities not maintained by Washoe County shall be privately maintained and perpetually funded by a homeowners association. As an alternative to a homeowners association, the developer may request the establishment of a County Utility Service Area under which fees would be paid for maintenance of the proposed storm drainage detention facility. The fee amount will be based on the additional service above that normally provided by the County to maintain new stormwater facilities dedicated by the developer (i.e., curb and gutter, drop inlets and piping). The County Engineer shall determine compliance with this condition. The maintenance and funding of these drainage facilities shall also be addressed in the CC&Rs to the satisfaction of the District Attorney's Office.
- 11. The maximum permissible flow velocity (that which does not cause scour) shall be determined for all proposed channels and open ditches. The determination shall be based on a geotechnical analysis of the channel soil, proposed channel lining and channel cross section, and it shall be in accordance with acceptable engineering publications/calculations. Appropriate linings shall be provided for all proposed channels and open ditches such that the 100-year flows do not exceed the maximum permissible flow velocity. The County Engineer shall determine compliance with this condition.
- 12. All slopes steeper than 3:1 shall be mechanically stabilized to control erosion. As an alternative to riprap, an engineered solution (geofabric, etc.) may be acceptable. The County Engineer shall determine compliance with this condition.
- 13. Drainage easements shall be provided for all storm runoff that crosses more than one lot. The County Engineer shall determine compliance with this condition.
- 14. Maintenance access roadways and drainage easements shall be provided for all existing and proposed drainage facilities. All drainage facilities located within Common Area shall be constructed with an adjoining minimum 12' wide gravel access road. Maintenance access road shall be provided to the bottom of proposed detention basins as well as over County owned and maintained storm drainage facilities. County Engineer shall determine compliance with this condition.
- 15. The project shall mitigate the increased stormwater volume produced from the development based on the 100 year-10 day storm event. Alternatives for mitigation include on-site retention with infiltration, excavation of material within or adjacent to the existing flood zone creating additional

effective flood volume, or, other means subject to approval by the County Engineer. For on-site storm water retention to be approved, the engineer must demonstrate through appropriate analyses (which may include, but not be limited to, geotechnical investigation, groundwater transport modeling, or other appropriate analysis) that infiltrated storm water runoff will not be transmitted to Swan Lake via groundwater. Excavations for storm water retention basins shall not be located within the 100-year floodplain or within the groundwater table or groundwater table which could be expected to occur during flood conditions.

- 16. The project shall mitigate the loss of Swan Lake flood pool volume and flood pool area for any portion of the development where fill is placed within areas located at or below the current FEMA designated 100-year water surface elevation or future revised 100-year flood plain elevation approved by the County Engineer. Mitigation of lost flood pool area shall provide at least equivalent storm water volume lost through evaporation.
- 17. A note shall be added to the final map and similar language contained with the project CC&R's stating that owners of parcels created by final map within this development shall not protest the formation of a Storm Water Utility District, Flood Control District, Special Assessment District or other funding mechanism which is approved and created for the purpose of storm water and/or flood water management.
- 18. The FEMA 100-year floodplain shall be shown on the final map and grading plan to the satisfaction of the County Engineer. All grading and construction in these areas shall be in conformance with the Washoe County Code Article 416.
- 19. Offsite drainage and common area drainage draining onto residential lots shall be perpetuated around the residential lots and drainage facilities capable of passing a 100-year storm shall be constructed with the subdivision improvements to perpetuate the storm water runoff to improved or natural drainage facilities. The maintenance of these drainage facilities shall be addressed in the CC&Rs to the satisfaction of the District Attorney's Office. The County Engineer shall determine compliance with this condition.
- 20. Prior to the finalization of the first final map, a maintenance and operation plan for the maintenance of the projects detention/retention basins shall be developed in accordance with the Washoe County Code Article 421.

TRAFFIC AND ROADWAY (COUNTY CODE 110.436)

- All roadway improvements necessary to serve the project shall be designed and constructed to County standards and specifications and/or financial assurances in an appropriate form and amount shall be provided. The County Engineer shall determine compliance with this condition.
- 2. Street names shall be reviewed and approved by the Regional Street Naming Coordinator.
- Proposed landscaping and/or fencing along street rights-of-way and within median islands shall
 be designed to meet American Association of State Highway and Transportation Officials
 (AASHTO) sight distances and safety guidelines. No tree shall overhang the curb line of any
 public street. The County Engineer shall determine compliance with this condition.
- 4. For any utilities placed in existing County streets, the streets shall be repaired to the satisfaction of the County Engineer. At a minimum, this will require full depth removal and replacement of asphalt for half the street width, or replacement of non-woven pavement reinforcing fabric with a 2" asphalt overlay for half the street width. Type II slurry seal is required for the entire street width with either option. Full width street improvements may be required if the proposed utility location is too close to the centerline of the existing street.
- Streetlights shall be constructed to Washoe County standards at locations to be determined at the final design stage. The County Engineer shall determine compliance with this condition.

- 6. AASHTO clear zones shall be determined for all streets adjacent to retaining walls or slopes steeper than 3:1. If a recoverable or traversable clear zone cannot be provided, an analysis to determine if barriers are warranted shall be submitted for approval. The County Engineer shall determine compliance with this condition.
- 7. All retaining walls that are within the slope failure wedge from Washoe County right-of-way shall be constructed of reinforced masonry block or reinforced concrete and designed by an engineer licensed in the State of Nevada. The County Engineer shall determine compliance with this condition. The maintenance of the retaining walls shall be by Homeowners Association and the CCR's shall clearly identify the HOA's maintenance responsibilities of retaining walls
- No retaining walls that retain soil from the County right-of-way shall be located within a plowed snow storage easement. The County Engineer shall determine compliance with this condition.
- No direct access from individual lots shall be allowed onto Lemmon Drive, Deodar Way and Estates Road.
- 10. Deodar Way shall be constructed to residential collector standards.
- 11. Deodar Way shall be constructed to half street improvements from Street 'A' to Estates Road.
- 12. With Appropriate curve warning signs and/or a lower speed limit shall be determined and posted on all horizontal roadway curves that do not meet the standard Washoe County 25-mile per hour design speed. The minimum centerline radius allowed shall be 100°. The County Engineer shall determine compliance with this condition.
- 13. Appropriate transitions shall be provided between the existing and proposed improvements at all proposed street connections. This may include removal of existing pavement. The County Engineer shall determine compliance with this condition.
- 14. A note shall be added to the final map and similar language contained with the project CC&R's stating that access to the site may be limited during flood events to emergency access routes.
- 15. Provide a minimum permanent paved emergency access road along Deodar or other approved alignment extending to Arkansas Drive which will allow for ingress and egress in the event of Lemmon Drive closure.



REGIONAL TRANSPORTATION COMMISSION

Metropolitan Planning · Public Transportation & Operations · Engineering & Construction Metropolitan Planning Organization of Washoe County, Nevada

February 1, 2018

FR: Chrono/PL 183-17

Mr. Roger Pelham, Senior Planner and Community Services Department Washoe County PO Box 11130 Reno, NV 89520

WTM18-001 (Lemmon Valley Heights)

Dear Mr. Pelham.

We have reviewed the subject application and have the following comments and recommendations.

Comments and Recommendations:

- Please have the developer contact Tina Wu, RTC Senior Transit Planner, at 775-335-1908 or twu@rtcwashoe.com, to discuss future transit improvements for this project.
- 2. The 2040 Regional Transportation Plan (RTP) identifies Lemmon Drive as an arterial with Moderate-Access control. To maintain arterial capacity, the following RTP access management standards should be maintained.

| Access Management Standards-Arterials ¹ and Collectors | | | | | | | |
|---|------------------|--|---|---|---|---------------------------------------|----------------------------------|
| Access Management Class | Posted Speeds | Signals Per Mile and Spacing ² | Median Type | Left From Major Street? (Spacing from signal) | Left From Minor Street or Driveway? | Right Decel Lanes at Driveways? | Driveway Spacing ³ |
| Moderate Access Control | 40-45 mph | 3 or less Minimum spacing 1590 feet | Raised or painted w/turn pockets | Yes 500 ft. minimum | No, on 6 or 8-lane roadways w/o signal | Yes ⁴ | 200 ft./300 ft. |

- On-street parking shall not be allowed on any new arterials. Elimination of existing on-street parking shall be considered a priority for major and minor arterials operating at or below the policy level of service.

 Minimum signal spacing is for planning purposes only; additional analysis must be made of proposed new signals in the context of planned signalized intersections, and other relevant factors impacting confider level of service.
- Minimum spacing from signalized intersections/spacing other driveways.
- If there are more than 60 inbound, right-turn movements during the peak-hour.
 - 3. The policy Level of Service (LOS) standard for Lemmon Drive is LOS D. Policy LOS for intersections shall be designed to provide a level of service consistent with maintaining the policy level of service of the intersection corridor. This project should be required to meet all the conditions necessary to complete road improvements to maintain policy LOS standards.
 - 4. The RTP identifies Lemmon Drive from Fleetwood Drive to Arkansas Drive to be widened from 2 to 4 lanes in the 2022-2026 timeframe. This project should be required to meet all the conditions necessary to complete road improvements to maintain policy LOS

RTC Board: Ron Smith (Chair) · Bob Lucey (Vice Chair) · Paul McKenzie · Vaughn Hartung · Neoma Jardon PO Box 30002, Reno, NV 89520 · 1105 Terminal Way, Reno, NV 89502 · 775-348-0400 · rtcwashoe.com

Page 2

WTM18-001 (Lemmon Valley Heights)

standards. Dedication of right of way or setbacks adequate to complete RTP improvements should be required as a condition of approval. See the attached typical 98' right of way section for a 4-lane facility. Additional right of way may be required for dedicated turn lanes at intersections.

- 5. The applicant may be eligible for a credit against the RRIF for right-of-way and/or construction of improvements to Lemmon Dr. To be eligible for a RRIF Waiver against the RRIF program, capital improvements must be included in the RRIF CIP. A letter requesting to enter into a RRIF Offset Agreement must be submitted prior to the initiation of work with a fully executed agreement in place before completion of work on the improvements. Questions regarding the RRIF program should be directed to Julie Masterpool, RTC Engineering Manager (775-348-0171).
- 6. The proposed tentative map shows a total of 206 single family detached homes with 90 dwelling units in the northerly portion of the site and 84 dwelling units in the southerly portion. Access to the northerly site will be via Deodar Way and Estates Drive to Lemmon Drive. Access to the southerly site will be via extensions of Palace Drive, Kess Way, and Patrician Drive.
- 7. The traffic study prepared by Solaegui Engineers and submitted with the application reviewed project impacts to the intersections of Lemmon Drive/Deodar Way and Lemmon Drive/Patrician Drive for the Model Year 2026 plus project volumes. All existing intersections are shown to perform within policy level of service with the proposed project.

Thank you for the opportunity to comment on these applications. Please feel free to contact me at 775-332-0174 or email me at rkapuler@rtcwashoe.com if, you have any questions or comments.

Sincerely

Rebecca Kapuler

Planner

Attachment

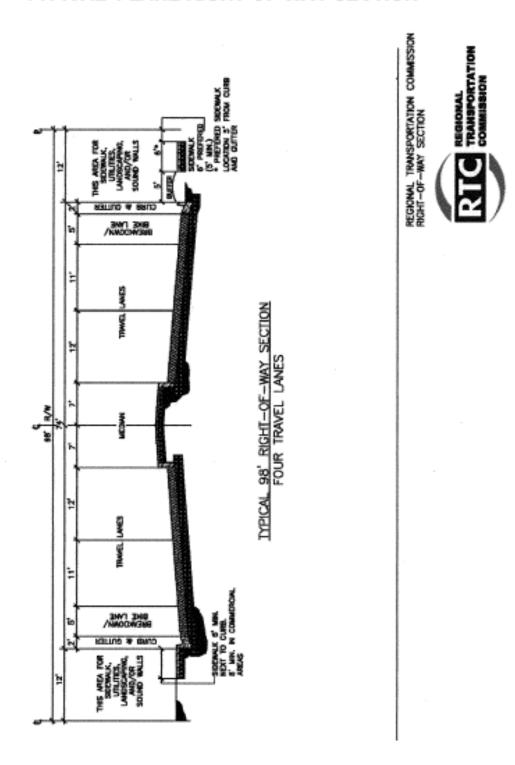
RK/jm

Copies:

Mojra Hauenstein, Washoe County Community Services Trevor Lloyd, Washoe County Community Services Jae Pullen, Nevada Department of Transportation, District II Daniel Doenges, Regional Transportation Commission Tina Wu, Regional Transportation Commission Mark Maloney, Regional Transportation Commission Julie Masterpool, Regional Transportation Commission David Jickling, Regional Transportation Commission

/877 Lemmon Valley Heights

TYPICAL 4-LANE RIGHT-OF-WAY SECTION



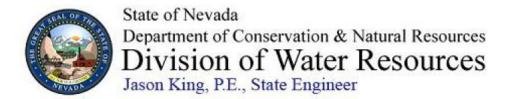
 From:
 Steve Shell

 To:
 Pelham, Roger

 Subject:
 WTM18-001

Date: Monday, February 12, 2018 1:29:31 PM

No water has been committed for this project. No other comments.



Steve Shell Water Resource Specialist II

Nevada Dept of Conservation & Natural Resources

Division of Water Resources 901 S. Stewart St., Ste. 2002

Carson City, NV 89701

Phone: 684-2836 Fax: 684-2811

sshell@water.nv.gov

water.nv.gov



February 6, 2018

Roger Pelham, MPA, Senior Planner Washoe County Community Services Planning and Development Division PO Box 11130 Reno, NV 89520-0027

RE: Lemmon Valley Heights; APN 080-635-01

Tentative Subdivision; WTM18-001

Dear Mr. Pelham:

The Washoe County Health District, Environmental Health Services Division (WCHD) has reviewed the above referenced project. Approval by the WCHD is subject to the following conditions:

Tentative Map Review and Final Map Conditions per NAC 278

The WCHD requires the following conditions to be completed prior to review and approval of any final map:

- Prior to any final grading or other civil site improvements, a complete water system plan and Water Project submittal for the referenced proposal must be submitted to Health District. The plan must show that the water system will conform to the State of Nevada Design, Construction, Operation and Maintenance Regulations for Public Water Systems, NAC Chapter 445A, and the State of Nevada Regulations Governing Review of Plans for Subdivisions, Condominiums, and Planned Unit Developments, NAC 278.400 and 278.410.
 - The application for a Water Project shall conform to the requirements of NAC 445A.66695.
 - b. Two copies of complete construction plans are required for review. All plans must include an overall site plan, additional phases that will eventually be built to indicate that the water system will be looped, all proposed final grading, utilities, and improvements for the proposed application.
- Mass grading may proceed after approval of the Tentative Map and after a favorable review by this Health District of a grading permit application.
 - The final map submittal shall include a Truckee Meadows Water Authority annexation and discovery with the mass grading permit.
- Improvement plans for the water system may be constructed prior to final map submittal <u>only</u> after Water Project approval by this Health District.
 - For improvement plans approved prior to final map submittal, the Developer shall provide certification by the Professional Engineer of record that the improvement plans were not altered subsequent to final map submittal.

ENVIRONMENTAL HEALTH SERVICES

1001 East Ninth Street | P.O. Box 11130 | Reno, Nevada 89520

775-328-2434 | Fax: 775-328-6176 | washoecounty.us/health
Serving Reno, Sparks and all of Washoe County, Nevada | Washoe County is an Equal Opportunity Employer



02/06/2018 Lemmon Valley Heights; APN 080-635-01 Tentative Subdivision; WTM18-001 Page 2

> Any changes to previously approved improvement plans made prior to final map submittal shall be resubmitted to this Health District for approval per NAC 278.290 and NAC 445A.66715.

The WCHD requires the following to be submitted with the final map application for review and approval:

- Construction plans for the development must be submitted to this Health District for approval. The
 construction drawings must conform to the State of Nevada Regulations Concerning Review of
 Plans for Subdivisions, Condominiums and Planned Unit Developments, and any applicable
 requirements of this Health District.
- 2. Prior to approval of a final map for the referenced project and pursuant to NAC 278.370, the developer must have the design engineer or a third person submit to the satisfaction this Health District an inspection plan for periodic inspection of the construction of the systems for water supply and community sewerage. The inspection plan must address the following and be included with the final map submittal:
 - The inspection plan must indicate if an authorized agency, city or county is performing inspection of the construction of the systems for water supply and community sewerage;
 - The design engineer or third person shall, pursuant to the approved inspection plan, periodically certify in writing to this Health District that the improvements are being installed in accordance with the approved plans and recognized practices of the trade;
 - c. The developer must bear the cost of the inspections; and
 - d. The developer may select a third-person inspector but the selection must be approved by the Health District or local agency. A third-person inspector must be a disinterested person who is not an employee of the developer.
- 3. Prior to final map approval, a "Commitment for Service" letter from the sewage purveyor committing sewer service for the entire proposed development shall be submitted to this Health District. The letter <u>must</u> indicate that the community facility for treatment will not be caused to exceed its capacity and the discharge permit requirements by this added service, or the facility will be expanded to provide for the added service.
 - A copy of this letter must be included with the final map submittal.
- Prior to final map approval, a "Commitment for Water Service" letter from the water purveyor committing adequate water service for the entire proposed development must be submitted to this Health District.
 - A copy of this letter must be included with the final map submittal.
- The final map submittal must include a letter from Nevada Division of Environmental Protection to the Health District certifying their approval of the final map.
- The final map application packet must include a letter from Division of Water Resources certifying their approval of the final map.
- Pursuant to NAC 278.360 of the State of Nevada Regulations Governing Review of plans for Subdivision, Condominiums, and Planned Unit Developments, the development of the subdivision must be carried on in a manner which will minimize water pollution.
 - Construction plans shall clearly show how the subdivision will comply with NAC 278.360.
- Prior to approval of the final map, the applicant must submit to the Health District the final map fee
- All grading and development activities must be in compliance with the DBOH Regulations Governing the Prevention of Vector-Borne Diseases.

02/06/2018 Lemmon Valley Heights; APN 080-635-01 Tentative Subdivision; WTM18-001 Page 3

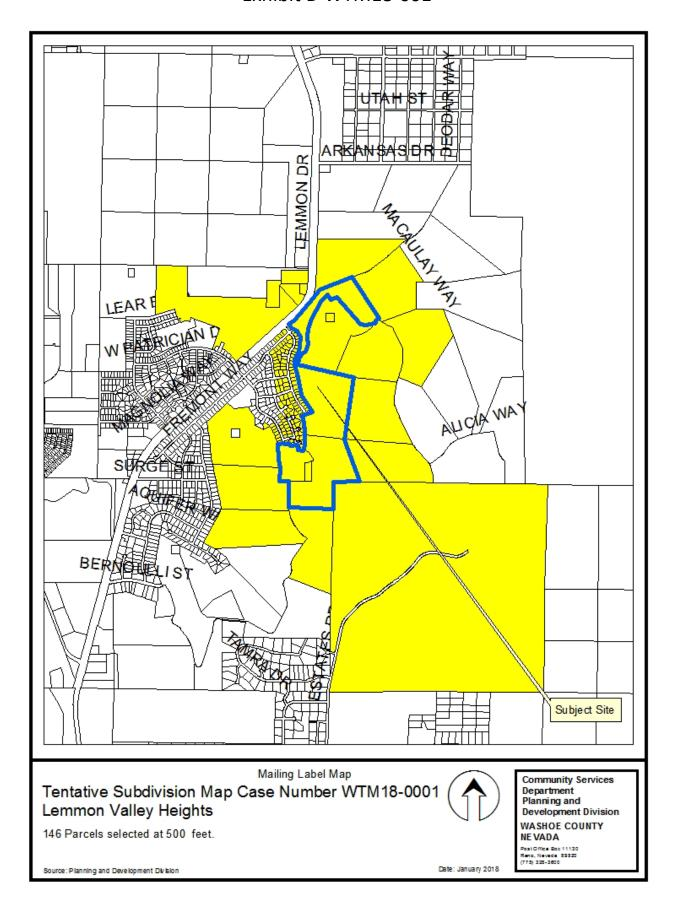
If you have any questions or would like clarification regarding the foregoing, please contact Wes Rubio, Senior Environmental Health Specialist at wrubio@washoecounty.us regarding all Health District comments.

Sincerely,

James English, REHS, CP-FS EHS Supervisor Waste Management/Land Development Programs

JE:wr

Exhibit D WTM18-001



Fxhibit F

From: sandi.mccue@charter.net

To: <u>Pelham, Roger</u>

Subject: Questions RE: Case #WTM18-001 (Lemmon Valley Heights)

Date: Friday, February 09, 2018 12:04:22 PM

Mr. Pelham,

Please email us the schedule for meetings regarding proposal #WTM18-001 (Lemmon Valley Heights). My husband and I are home owners on Kess Ct., Lemmon Valley, and have several concerns with the proposed development adjacent to our neighborhood.

Our first and most pressing concern is that after reviewing the tentative map we are one of four homeowners who may lose access to our alleyway. After spending thousands of dollars creating RV and trailer parking in our backyard, we are concerned that the map shows a house blocking our alley. How will access for our RV vehicles and the large telephone and cable trucks who also use the alley be handled?

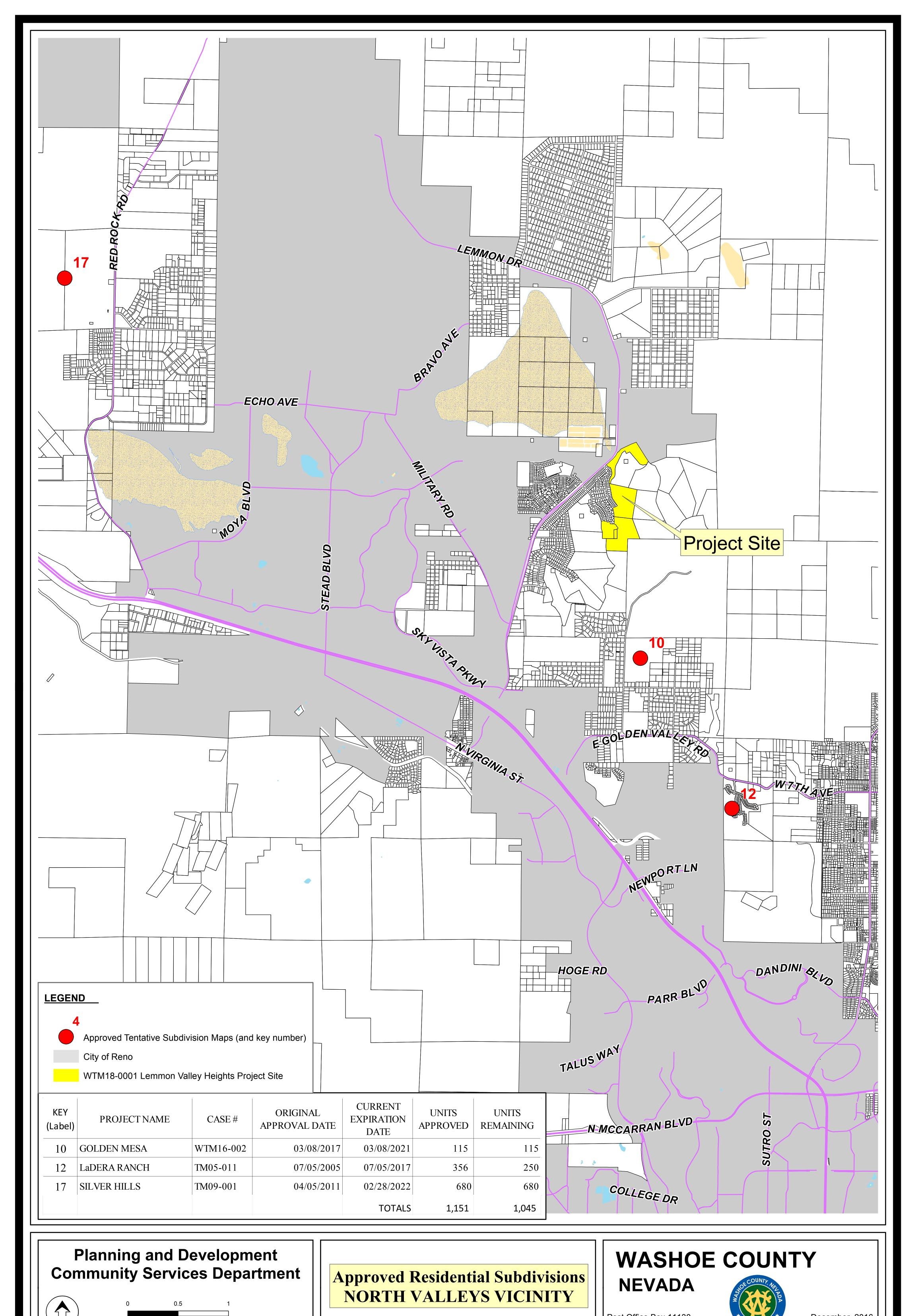
We are also concerned with overcrowding due to reduced setbacks. This neighborhood was built on approx. 1/3 acre lots and lends itself to a quiet rural lifestyle. That many homes on much smaller lots with much narrower streets will cause traffic congestion and could cause noise and light pollution.

Although we are concerned that the rerouting of Patrician to the south onto Kess Way may block back access to Golden Valley, we are more concerned that a main thoroughfare for traffic coming from Golden Valley could be paved and would be funneled down the narrow, often child-filled neighborhood Kess Way.

Any clarification on this issues would be appreciated. We will be attending all meetings until these issues have been resolved. We will be presenting the information to those other home owner who share our alleyway and hope that legal assistance won't be necessary to protect our alley access.

Thank you for your assistance,

David and Sandra McCue



Miles

G:\arcdata\projects\approve_unb\SWTM_App_unbuilt_Dec2016.mxd

